

Honingham Thorpe New Settlement Archaeological Desk-based Assessment

November 2018

Client:

Report No: Issue No: OA Reference No: NCCES Reference: NGR:

Brown & Co 2257

1 XNFHTP18 CNF48521 centred on TG120100





| Client Name: | Brown & Co. |
|----------------------------|---|
| Document Title: | Honingham Thorpe New Settlement |
| Document Type: | Archaeological Desk-based Assessment |
| Report No.: | 2257 |
| Grid Reference: | Centred on TG120100 |
| NCCES Reference: | CNF48521 |
| Site Code/Event No.: | ENF145586 |
| OA Invoice Code: | XNFHTP18 |
| | |
| OA Document File Location: | Y:\Norfolk\XNFHTF18_Honingham\Project Reports |
| OA Graphics File Location: | Y:\Norfolk\XNFHTF18_Honingham\Project Data\Graphics |
| | ······································ |
| Issue No: | 1 |
| Date: | November 2018 |
| Prepared by: | Rob Wiseman (Project Officer) |
| Edited by: | Lawrence Billington (Post-excavation Project Officer) |
| Approved for Issue by: | Paul Spoerry (Regional Manager) |

Signature:

Disclaimer:

This document has been prepared for the titled project or named part thereof and should not be relied upon or used for any other project without an independent check being carried out as to its suitability and prior written authority of Oxford Archaeology being obtained. Oxford Archaeology accepts no responsibility or liability for the consequences of this document being used for a purpose other than the purposes for which it was commissioned. Any person/party using or relying on the document for such other purposes agrees and will by such use or reliance be taken to confirm their agreement to indemnify Oxford Archaeology for all loss or damage resulting therefrom. Oxford Archaeology accepts no responsibility or liability for this document to any party other than the person/party by whom it was commissioned.

| OA South | |
|-------------|--|
| Janus House | |
| Osney Mead | |
| Oxford | |
| OX2 0ES | |
| | |

t. +44 (0)1865 263 800

OA East 15 Trafalgar Way Bar Hill Cambridge CB23 8SG

t. +44 (0)1223 850 500

e. info@oxfordarch.co.uk w. oxfordarchaeology.com Oxford Archaeology is a registered Charity: No. 285627 OA North Mill 3 Moor Lane Mills Moor Lane Lancaster LA1 1QD t. +44 (0)1524 880 250

.....

1



©Oxford Archaeology Ltd



Honingham Thorpe New Settlement

Archaeological Desk-based Assessment

Written by Rob Wiseman BSc MA (Arch) PhD MCIfA

Illustrations by Charlotte Walton MPhil MCIfA and Gillian Greer BSc MAAIS

Contents

Summary 1

| 1 | INTRODUCTION |
|------|---|
| 2 | LOCATION, TOPOGRAPHY AND GEOLOGY |
| 3 | SOURCES CONSULTED |
| 3.1 | Topography4 |
| 3.2 | Norfolk Historic Environment Record & National Mapping Programme4 |
| 3.3 | Norfolk Records Office |
| 3.4 | Portable Antiquities Scheme |
| 4 | PLANNING BACKGROUND |
| 4.1 | Ancient Monuments and Archaeological Areas Act 19795 |
| 4.2 | Hedgerow Regulations 19975 |
| 4.3 | National Planning Policy |
| 4.4 | Norfolk Strategic Planning Framework |
| 5 | WALKOVER SURVEY |
| 6 | ARCHAEOLOGICAL BASELINE |
| 6.1 | Scheduled Monuments |
| 6.2 | Listed Buildings |
| 6.3 | Cartographic and historic evidence |
| 6.4 | Historic Landscape Characterisation12 |
| 6.5 | Hedgerows |
| 6.6 | Previous Archaeological Investigations14 |
| 6.7 | Palaeolithic (500,000 – 10,000 BC)16 |
| 6.8 | Mesolithic (10,000 – 4,000 BC) |
| 6.9 | Neolithic (4,000 – 2,200 BC) |
| 6.10 | Bronze Age (2,200–800 BC) |
| 6.11 | Iron Age (800 BC – AD 43) |
| 6.12 | Romano-British Period (AD 43–410)21 |



| | | | _ |
|------|--------------|---|---|
| 6.13 | Anglo-Saxon | AD 410 – 1066) | 3 |
| 6.14 | Medieval Per | iod (AD 1066–1550)2! | 5 |
| 6.15 | Post-Medieva | ll Period (AD 1550–1900)29 | 9 |
| 6.16 | 20th Century | | 4 |
| 6.17 | Undated crop | marks and earthworks34 | 4 |
| 7 | PREVIO | US IMPACTS AND SURVIVAL | 6 |
| 8 | ARCHA | OLOGICAL POTENTIAL (FIGS 29-34) | 7 |
| 9 | FUTURE | WORK | 9 |
| 10 | CONCLU | JSION | 0 |
| APPE | NDIX A | GAZETTEER OF KNOWN ARCHAEOLOGY WITHIN THE STUDY AREA 43 | 3 |
| APPE | NDIX B | BIBLIOGRAPHY | 5 |



List of Figures

| Fig. 1 | Site location showing development area (red) |
|-------------|---|
| Fig. 2 | Lidar map of the Site and Study Area (hillshade), with 5m contours overlaid |
| Fig. 3a & b | Historic Landscape Characterization 2009 |
| Fig. 4 | Norfolk Historic Environment Records entries: Palaeolithic |
| - | Norfolk Historic Environment Records entries: Mesolithic |
| Fig. 5 | |
| Fig. 6 | Norfolk Historic Environment Records entries: Neolithic |
| Fig. 7 | Norfolk Historic Environment Records entries: Bronze Age |
| Fig. 8 | Norfolk Historic Environment Records entries: Iron Age |
| Fig. 9 | Norfolk Historic Environment Records entries: Roman |
| Fig. 10 | Norfolk Historic Environment Records entries: Anglo-Saxon |
| Fig. 11 | Norfolk Historic Environment Records entries: Medieval |
| Fig. 12 | Norfolk Historic Environment Records entries: Post-medieval |
| Fig. 13 | Norfolk Historic Environment Records entries: 20th century |
| Fig. 14 | Cropmarks and earthworks recorded by the National Mapping Programme (2009) |
| Fig. 15 | Plan of archaeological events in the Search Area |
| Fig. 16 | Detail from William Faden's map of Norfolk, 1797 (Norfolk Record Office RFM |
| | 1/16/2 1031X2) |
| Fig. 17 | Detail from Andrew Bryant's map of Norfolk, 1826 (Norfolk Record Office |
| 87 | RFM 1/100/1 1030X9) |
| Fig. 18 | First Edition Ordnance Survey (Sheet LXII NE, 1886; LXII NW, 1885; LXII SE, |
| 1 6. 10 | 1887; LXII SW, 1887) |
| Fig. 19 | Second Edition Ordnance Survey (Sheet LXII NE, 1908; Sheet LXII NW, 1907; |
| 1 lg. 19 | Sheet LXII SE, 1908; Sheet LXII SW, 1907) |
| Fig. 20 | |
| Fig. 20 | Provisional Edition Ordnance Survey (Sheet TG 01 SE, 1959; Sheet TG 11 SW, |
| Fi= 01 | 1957; Sheet TG 00 NE, 1959; Sheet TG 10 NW, 1957) |
| Fig. 21 | Ordnance Survey 10000 Series (Sheet TG 01 SE, 1982; Sheet TG 11 SW, 1976; |
| F'. 22 | Sheet TG 00 NE, 1982; Sheet TG 10 NW, 1976) |
| Fig. 22 | Detail from A Map of an Estate of Thomas Greene Esquire: Marlingford, Great |
| | Melton and Easton, 1743 (Norfolk Record Office BR 276/1/949) |
| Fig. 23 | Marlingford Parish Map, 1812 (Norfolk Record Office NRS 4127) |
| Fig. 24 | Marlingford Inclosure Map, 1863 (Norfolk Record Office BR 276/1/1015/2) |
| Fig. 25 | A Map of the Estate of Isreal Long, Esquire, 1733 |
| | (Norfolk Record Office STA 875) |
| Fig. 26 | Detail from the Colton Inclosure Map, 1801. |
| | (Norfolk Record Office C/Sca 2/75) |
| Fig. 27 | Detail from the Honingham Tithe Map (1839). |
| | (Norfolk Record Office BR 276/1/257) |
| Fig. 28 | Detail from the Easton Tithe Map, early 19 th century |
| | (Norfolk Record Office DN/TA) |
| Fig. 29 | Archaeological potential within the Site: Paleolithic, Mesolithic and Neolithic |
| Fig. 30 | Archaeological potential within the Site: Bronze Age to Early Iron Age |
| Fig. 31 | Archaeological potential within the Site: Later Iron Age to Roman |
| Fig. 32 | Archaeological potential within the Site: Anglo-Saxon |
| 0 | - 0 |



| Fig. 33 | Archaeological potential within the Site: Medieval |
|---------|--|
| Fig. 34 | Archaeological potential within the Site: Post-medieval and modern |

List of Plates

| Plate 1 | St Peter's Church, Easton (viewed from the south) |
|----------|---|
| Plate 2 | View towards the Site from the door of St Peter's Church, Easton, showing |
| | the screening woodland (view to the south west) |
| Plate 3 | View of the Site from the woodland south of St Peter's Church, Easton (view to the southwest) |
| Plate 4 | Historic hedge on the boundary of Easton and Honingham parishes (viewed from the north west) |
| Plate 5 | Old Hall, Colton |
| Plate 6 | Barn attached to Old Hall, Colton |
| Plate 7 | View of fields to the north west of Greenacres Farm, Honingham, showing woodland screening the farm from the Site |
| Plate 8 | View of the valley to the north east of Greenacres Farm (looking north) |
| Plate 9 | The site of the Bronze Age barrow field north of Grange Lane, Honingham (northing north east) |
| Plate 10 | Site of the evaluation to the north of Grange Lane, Honingham (looking north east) |
| Plate 11 | Sunken lane west of Grange Lane, Honingham |
| Plate 12 | St Andrew's Church, Honingham, with large trees immediately to the west |
| Plate 13 | View from St Andrew's Church towards the Site, showing the A47 (view facing south) |
| Plate 14 | St Mary's Church, Marlingford |
| Plate 15 | View towards the north west from St Mary's churchyard, showing the screening woodland |
| Plate 16 | The Mill at Marlingford |
| Plate 17 | St Botolph's Church, Barford |
| | |



Summary

Oxford Archaeology was commissioned by Brown & Co. to undertake a deskbased assessment (DBA) of a 368 ha. site in Norfolk, lying mostly in the parishes of Honingham and Marlingford & Colton. Most of the Site consists of a gently rolling plateau used for agriculture, dropping down to the River Tud in the north and River Yare in the south.

Heritage assets from prehistory to the modern period have been identified and mapped. The evidence reviewed includes listed buildings, cropmarks, findspots, historic maps, geophysical surveys and excavation reports.

Evidence for the Palaeolithic, Mesolithic and Neolithic periods (c. 500,000 – 2200 BC) is concentrated along the two river corridors to the north and south of the site. Here, there is a **moderate** potential for recovering worked flints from the topsoil, with a **low** potential of recovering *in situ* flint scatters, pits or burnt mounds in a few specific locations, and **low** potential for finds elsewhere.

During the Bronze Age (c. 2200 – 800 BC), activity spread out from the rivers. In particular, there is a group of ring ditches relating to plough levelled Bronze Age round barrows in the northern part of the site. There is **high** potential for further Bronze Age finds immediately around these, with **moderate** potential along the river valleys. There is **low** potential elsewhere.

For the Iron Age and Roman periods (800 BC – AD 400), there is a **low** to **moderate** probability of low-level field boundaries over much of the site. There is a **high** potential for Roman cremation burials and perhaps other activity around a group of Bronze Age barrows east of Greenacres Farm.

There is **moderate** potential for Anglo-Saxon (AD 410 - 1066) settlement activity around Colton, Easton and St Andrews' Church, Honingham. Over the rest of the Site, there is a **low-to-moderate** chance of middle and late Saxon field systems/boundaries.

There is **high** potential for medieval (AD 1066 – 1550) settlement activity around Colton, St Andrew's Church, Honingham and St Peter's Church, Easton. The rest of the Site is likely to have been used for arable cultivation, and so there is a **moderate** potential for finding former field boundaries and **low** potential for remains of ridge and furrow.

Historic mapping suggests that all of the site was used for arable cultivation during the post-medieval and modern periods (AD 1550 and after). There is a **high** potential for recovering remains relating to agricultural activity close to villages and established farms (notably Greenacre Farm, Colton) and in the fields immediately south of modern Honingham, including the site of a 19th century brick works. Remains of field boundaries removed in more recent times will be found over much of the site, but will be of low archaeological significance.



1 INTRODUCTION

- 1.1.1 Oxford Archaeology (OA) was commissioned by Brown & Co. to carry out an archaeological desk-based assessment for an area of land in Honingham Parish and Marlingford & Colton Parish, Norfolk, henceforth known as 'the Site'. The site is centred on NGR TG120100, and its location is shown on Fig. 1.
- 1.1.2 The aim of this project was to:
 - provide an assessment of the archaeological potential of the site;
 - assess the likely impacts of previous development on the survival of any archaeological remains; and
 - assess the potential for impacts from the proposed development on the surviving archaeological resource.
- 1.1.3 For the purpose of this report a variety of archaeological sources consulted for an area within a 1.0 km radius from the boundary of the site (the Study Area). This covered a total area of 1,959 ha (Fig.2). The sources consulted are discussed in Section 3.
- 1.1.4 This assessment was undertaken in reference to the Norfolk County Council Environment Service (NCCES) *Standards for Development-Led Archaeological Projects in Norfolk* (Robertson et al 2018) and the Chartered Institute for Archaeologist's *Standard and guidance for historic environment desk-based assessments* (CIFA 2014) and has been allocated a Norfolk Historic Environment Event Number: ENF145586.

2 LOCATION, TOPOGRAPHY AND GEOLOGY

- 2.1.1 The site is located mostly in the parishes of Honingham and Marlingford and Colton, Norfolk, and measures approximately 368 hectares in area. It stretches from the A47 in the north to the River Yare in the south.
- 2.1.2 The site lies on a low rise between the River Tud in the north and the River Yare in the south. The highest point lies at 50m OD around Colton, and drops away to 18m OD on the River Yare and 22m OD on the River Tud. Generally, the land slopes only very gently, except above the river Yare, where two steep dry valleys run down to the river around TG 115 090. There is another shallower dry valley running north into the River Tud around TG 108 111 (see Plate 8). The topography is illustrated in Fig. 2.
- 2.1.3 The bedrock deposit underlying the site is chalk belonging to the White Chalk Subgroup. Most of the site is overlain by diamicton ('boulder clay') of the Lowestoft Formation with some deposits of glacial sands and gravels belonging to the Sheringham Cliffs formation.

©Oxford Archaeology Ltd



- 2.1.4 In the floodplain of the River Tud are glacially-deposited sands and gravels of the Leet Hill Sand and Gravel Member, overlain by alluvium. Along the River Yare are sands and gravels belonging to the First River Terrace, again overlain by alluvium.
- 2.1.5 There are over 100 boreholes recorded by the British Geological Survey (BGS) within the Study Area (BGS Geology of Britain viewer). They show that, at the highest point of the site, where the superficial deposits are at their thickest, the Lowestoft Formation is up to 9m thick, and the Sheringham Cliffs formation 7m thick. At this point, the White Chalk bedrock lies up to 20m below ground surface. In areas where there is no overlying Lowestoft Formation, the Sheringham Cliffs Formation is 13 20m thick over the White Chalk.
- 2.1.6 Springs are recorded at the interface of the terrace gravels and boulder clay, and several wells in the wider area are located at this interface (including examples at TG 1029 1182, TG 1130 0770 and TG 09580 30893).
- 2.1.7 The soils over most of the site are recorded at stagnogleyic argillic brown earths (1983). Argillic brown earths indicate the soil formed under long-term woodland, although stagnogleyic soils are prone to waterlogging. Cranfield University's Soilscapes scheme describes soil on the site (Soilscape 8) as slightly acid loamy and clayey soils with impeded drainage. They have moderate to high fertility, and are suitable for arable and pasture.
- 2.1.8 In those parts at the south of the site, along the River Yare's floodplain, the soils are peaty and typical stagnogey soils (Soil Survey of England and Wales 1983). They have a high water table, and are most typically used as wet meadows.

3 SOURCES CONSULTED

3.1 Topography

3.1.1 The topography of the site shown in Fig. 2 is derived from lidar data distributed by the Environment Agency.

3.2 Norfolk Historic Environment Record & National Mapping Programme

- 3.2.1 The Norfolk Historic Environment Record (NHER) supplied the data of known heritage assets and events within the Site and the surrounding Study Area. All the known heritage assets are listed in the gazetteer in Appendix A. The locations of HER entries, organized by period, are shown in Figs 4-13.
- 3.2.2 The entire Study Area has previously been included in the National Mapping Programme (NMP), which has recorded cropmarks and earthworks. Records were provided by the NHER. Features recorded by the NMP are shown in Fig. 14



3.2.3 Fig. 15 shows archaeological events recorded by the NHER. These include fieldwalking, geophysical survey, watching briefs, trial trench evaluation, and archaeological excavations.

3.3 Norfolk Records Office

3.3.1 Historic maps and records were sourced from the Norfolk Records Office, Groundsure and the Ordnance Survey. Figs 16-28 show historic maps of the Study Area (with relevant Norfolk Records Office reference numbers).

3.4 Portable Antiquities Scheme

3.4.1 Finds made by the public (particularly metal detectorists) and reported to the Portable Antiquities Scheme were checked via the PAS's online database, <u>www.finds.org.uk</u>. Although finds recorded in the PAS database are regularly uploaded to the NHER this search was able to identify several records not yet recorded in the NHER. The location of PAS findspots is protected, and the PAS does not permit them to be made public with an accuracy of more than 1km. Consequently, while the text below described findspots broadly, specific locations are not shown in any of the figures. The PAS database also refers to entries in the Celtic Coin Index (CCI) held at Oxford University.

4 PLANNING BACKGROUND

4.1 Ancient Monuments and Archaeological Areas Act 1979

4.1.1 The Ancient Monuments and Archaeological Areas Act (1979), specifies that an archaeological site or historic building of national importance can be designated as a Scheduled Monument and registered with the Department of Culture, Media and Sport (DCMS). Under the terms of the Act, any development that could affect either the scheduled monument or its setting requires Scheduled Monument Consent. Historic England provide advice to DCMS regarding individual applications for Scheduled Monument Consent, and also offers advice on the management of scheduled monuments.

4.2 Hedgerow Regulations 1997

- 4.2.1 Under the Hedgerow Regulations 1997, hedgerows are deemed to be historically important if they have existed for 30 years or more and meet one of the following:
 - i. the hedgerow marks the boundary or part of a boundary, of at least one historic parish or township existing before 1850
 - ii. the hedgerow incorporates or is associated with an archaeological feature in the list of Scheduled Monuments compiled by the Secretary of State under the Ancient Monuments and Archaeological Areas Act 1979



- iii. the hedgerow marks the boundary of a pre-1600 estate or manor recorded at the relevant date in a Sites and Monuments Record or in a document held at that data at a Record Office
- iv. the hedgerow is an integral part of a field system pre-dating the Inclosure Acts.

4.3 National Planning Policy

- 4.3.1 The National Planning Policy Framework (NPPF: issued July 2018) sets out the Government's planning policies on the conservation of the historic environment.
- 4.3.2 Paragraphs 189 and 190 state:

"189. In determining applications, local planning authorities should require an applicant to describe the significance of any heritage assets affected, included any contribution made by their setting. The level of detail should be proportionate to the assets' importance and no more than is sufficient to understand the potential impact of the proposal on their significance. As a minimum the relevant historic environment record should have been consulted and the heritage assets assessed using appropriate expertise where necessary. Where a site on which development is proposed includes, or has the potential to include, heritage assets with archaeological interest, local planning authorities should require developers to submit an appropriate desk-based assessment and, where necessary, a field evaluation.

190. Local planning authorities should identify and assess the particular significance of any heritage asset that may be affected by a proposal (including by development affecting the setting of a heritage asset) taking account of the available evidence and any necessary expertise. They should take this into account when considering the impact of a proposal on a heritage asset, to avoid or minimize any conflict between the heritage asset's conservation and any aspect of the proposal."

4.4 Norfolk Strategic Planning Framework

4.4.1 In 2017, Norfolk's Local Planning Authorities prepared a joint framework, including shared objectives. The following agreement applies to the historic environment:

Agreement 2 - In preparing their Local Plans the Norfolk Planning Authorities will seek to positively contribute towards the delivery of the following vision.

"By the middle of the 21st century Norfolk will be increasingly recognised nationally for having a strong and vibrant economy providing high quality economic opportunities for residents in urban and rural areas. Its settlements and key infrastructure will be physically resilient to the impacts of climate change. The natural, built and historic environments will be enhanced through the regeneration of settlements, safeguarding and enhancement of current assets and networks, improving both biodiversity and the quality of life for residents. Housing needs will be met in full in socially inclusive communities. The County will be better



connected by having good transport links to major cities in the UK and Europe and excellent digital connectivity. A good relationship between homes and jobs will minimise the need to travel and residents will have choice about how they meet their demand for local travel."

5 WALKOVER SURVEY

- 5.1.1 A walkover survey of the site was carried out on the 13 November 2018 in sunny conditions, with some light cloud. Owing to the size of the site, the walkover focused on those parts around Grade I and II* Listed buildings directly visible from the Site which may be impacted by development, along with previously investigated areas with demonstrably high archaeological potential.
- 5.1.2 Most of the site is used for arable farming. It comprises open fields, bounded by hedges, many with occasional trees. There are also some areas of woodland. Combined with the generally low, rolling topography, the result is that there are few areas with wide views, and most views are limited to under 500m. Most roads within the site are single lane only.
- 5.1.3 The walkover survey was able to demonstrate that development within the Site will have limited impact on the setting of the four Grade I and II* listed buildings immediately adjacent to (but outside the boundaries of) the Site:
 - St Peter's Church, Easton (NHER 7827), is a Grade I listed building (Plate 1). It lies just outside the north east corner of the Site. It is screened from all parts of the site by a small area of woodland (Plate 2).
 - St Andrew's Church, Honingfield (NHER 7823), is Grade II* listed (Plate 12). It lies immediately north of the site, on the A47. Its setting is bounded on the east and west by large trees. The northern 300m of the Site will be partially visible from the Church (Plate 13), although it is currently screened by large hedges along the south of the A47. The A47 itself is a busy road, and lies only 50m from the church.
 - St Mary's Church, Marlingford (NHER 9281; Plate 14) is Grade II* listed, and lies 650m from the nearest part of the site, to the northwest. It is well screened from views of the Site by a band of woodland, including many mature trees (Plate 15).
 - St Botolph's Church, Barford (NHER 9282; Plate 17) is Grade II* listed. The southern boundary of the Site lies over 500m to the north, on the opposite bank of the River Yare. There are trees and hedges within 100m of the church, which largely screen the church from the southern margins of the Site. Most of the Site will not be visible from the church, as the land rises north of the river. Colton's Wood an area of ancient woodland within the Site is visible from the church, but at a distance of 1km.



- 5.1.4 There are two other Grade II listed buildings close to the Site boundaries and were also assessed during the walkover survey:
 - The Old Hall and Barn, Colton (Plates 5 & 6), lies 300m from the Site boundary. It was not possible to access this part of the site to assess any impact on historic setting. However, both the Hall and the historic barns lies on the western side of the farm, on The Street, Colton and inspection from the road suggests they are partly screened from the Site by later farm buildings.
 - Greenacres Farm house lies less than 200m from the Site boundary. However, it is set in a low valley, with woodland belts and hedges along most of the surrounding ridgelines (Plate 7). Its historic and visual setting is therefore unlikely to be impacted by development.

6 ARCHAEOLOGICAL BASELINE

This section presents and reviews the archaeological evidence from the Study Area. This includes summaries of Listed Buildings, the cartographic and historic evidence, Historic Landscape Characterisation, extant hedgerows and previous archaeological investigations (Sections 6.1-6.6). This is followed by period specific descriptions of the archaeological evidence from the Study Area, from the Paleolithic to the modern period, drawing on all of the sources described in Section 3 (Sections 6.7-6.16). This Section concludes with a discussion of the undated cropmarks and earthworks (Section 6.17).

6.1 Scheduled Monuments

6.1.1 There are no Scheduled Ancient Monuments within the Site boundaries or the Search Area.

6.2 Listed Buildings

6.2.1 There are no listed buildings within the Site, and a total of 24 in the 2000 ha of the Study Area, discussed by parish below. Of these, one is Grade I listed (St Peter's Church, Easton), and five Grade II* (St Andrew's Church, Honingham; St Mary's Church, Marlingford; St Botolph's Church, Barford; West Lodge, Easton; The Old Hall, East Tuddenham). As noted in Section 5, the walkover survey established that development of the Site will have only limited impact on the settings of all of these buildings, owing to the presence of woodland, large screening trees, and topography. The impact of development on the remaining listed buildings has been assessed through desk based analysis of cartographic/topographic data.

Honingham

| NHER No | Name | Grade | Location |
|---------|---|-------|----------------|
| 9280 | Church of St Andrew, Honingham (Plate 12) | II* | TG 1141 1124 |
| 12610 | 39, 40 and 41 The Street, Honingham | II | TG 1009 1179 |
| 37298 | Church Farm, Honingham | II | TG 11759 11330 |

©Oxford Archaeology Ltd



| 37298 | Barn at Church Farm | П | TG 11759 11330 |
|-------|---------------------|----|----------------|
| 42009 | Greenacres Farm | II | TG 10288 10838 |

- 6.2.2 The Church of St Andrew on the A47 (Plate 12) is screened on both east and west sides by large trees, which considerably narrow the field of view from the church. They also screen view of the church and tower from road and land to the east. The Site is also screened from the site by large hedges, so that only a small part of the field immediately to the southwest is visible from the church grounds (Plate 13).
- 6.2.3 Church Farm appears to be large screened from the site by woodland.
- 6.2.4 The Site is not visible from the three listed buildings on The Street, Honingham nor, indeed, from any part of Honingham village.
- 6.2.5 Greenacres Farm is largely surrounded by the Site. However, it lies is a shallow valley, edge by woodland (Plate 7), and together they screen the farm buildings from parts of the site to the north, northeast, east, and southeast. Only development to the north-west might be visible from the farm buildings.

East Tuddenham

| NHER No | Name | Grade | Location |
|---------|------------------------|-------|--------------|
| 13158 | The Old Hall | * | TG 0883 1109 |
| 13158 | Barn at The Old Hall | II | TG 0883 1109 |
| 7308 | Post medieval icehouse | П | TG 0961 1155 |
| 46544 | Berry Hall | П | TG 0955 1195 |

6.2.6 Because of the fall of the land, none of the Site is visible from either Berry Hall or The Old Hall. While the icehouse is within 300m of the north-eastern corner of the Site, it is located within woodland, which screens it from the proposed development.

Easton

| NHER No | Name | Grade | Location |
|---------|-------------------------------------|-------|--------------|
| 7827 | St Peter's Church, Easton (Plate 1) | Ι | TG 1300 1097 |
| 12600 | West Lodge, Easton | * | TG 1346 1126 |
| 19257 | Hill Farm House | II | TG 1322 1162 |

- 6.2.7 The Grade I listed church of St Peter (Plate 1), off Dereham Road Easton, is currently screened from the site by boundary trees and a small wood planted to the west (Plate 2). If these trees were to be removed, then the church would be visible from all parts of Easton parish within the Site.
- 6.2.8 The northeastern corner of the site as far as Blind Lane is visible on the horizon from Hill Farm House, although at a distance of 1.3 kilometres.
- 6.2.9 The Site is not visible from West Lodge.

Colton

NHER No Name

Grade Location



| 44520 | The Old Hall, The Street, Colton (Plate 5, 6) | П | TG 11048 09565 |
|-------|---|----|----------------|
| 44521 | The Old Horse and Groom, The Street, Colton | II | TG 10884 09777 |

6.2.10 Because the land at The Old Hall (Plates 5, 6) slopes generally to the south and west, little of the Site to the east appears to be visible from the farm buildings – although it was not possible to access this part of the site to confirm. The Old Horse and Groom is screened from the Site by surrounding buildings and trees in the village.

Marlingford

| NHER No | Name | Grade | Location |
|---------|--|-------|----------------|
| 9281 | St Mary's Church, Marlingford (Plate 14) | * | TG 1271 0832 |
| 9276 | Marlingford Mill (Plate 16) | II | TG 1287 0834 |
| 13770 | The Square, Marlingford | II | TG 1304 0916 |
| 21230 | The Old Rectory, Marlingford | II | TG 1296 0866 |
| 44519 | Malthouse | II | TG 11007 09741 |

6.2.11 Because the sites in Marlingford are close by the River Yare, they lie low in the landscape, and the bulk of the Site on the plateau is not visible from them. The exception is the southern slopes of the Site, including the ancient woodland of Colton Wood, which are visible from the river valley. St Mary's Church (Plate 14) is screened from views of the Site by an area of woodland (Plate 15).

Barford

| NHER No | Name | Grade | Location |
|---------|---|-------|----------------|
| 9282 | St Botolph's Church, Barford | * | TG 1069 0799 |
| 37016 | School Farm | П | TG 1143 0774 |
| 40332 | Swallow Cottage, Chapel Street, Barford | П | TG 1165 0780 |
| 40333 | Dalstrand, Chapel Street, Barford | II | TG 11642 07792 |

6.2.12 The village of Barford is built on a slight rise to the south of the Site. Most of the village lies on the southern side, and so is largely screened from the site. St Botolph's Church, to the northwest of the village, has views of the southern slope of the Site (including Colton wood), but the plateau is beyond the horizon.

Barnham Broom

| NHER No | Name | Grade | Location |
|---------|---------------|-------|--------------|
| 33546 | Hollands Hill | II | TG 0966 0799 |

6.2.13 From Hollands Hill house, the southern slopes of the site are visible, although much of what is visible is existing woodland.

6.3 Cartographic and historic evidence

Placenames

6.3.1 All of the village names in the Study Area – East Tuddenham, Honingham, Easton, Colton, Marlingford, and Barford – are attested in the Domesday Book (AD 1086) as east tudenham, hunincham, eastuna, coletuna, marthingeforda/melingeforda, and



bereforda respectively (Mills 2011). On linguistic grounds, only Tuddenham might date from the Early Saxon period ('Tud(a)'s farm; **Tuda-n-hām*), although its relationship with the River Tud is unclear. Honingham, Easton and Colton probably post-date AD 700. Names ending in *-ton* only appear after that date in any number, and *-ingham* post-dates the Early Saxon village names in *-hām*: the *-ing* suffix denotes a group of people. Easton mean 'East-enclosure', Colton means 'Cola's enclosure', Honningham mean 'Huna's people's farm', Marlingford from 'Marthel's people's ford', where **Cola, *Huna* and **Maerthel* are all men's names. Barford is not specific to any phase of Anglo-Saxon names: the element *bere-* may refer either to 'bearing/carrying' or 'barley'.

Maps

- 6.3.2 The Norfolk Record Office does hold a terrier dating to the reign of Elizabeth I (NRO ref. JER 91a-c 621X6), but unfortunately, the corresponding map has been lost. Evidence from this source has consequently not been included in this assessment.
- 6.3.3 Faden's county map of 1797 shows only three roads within the Site boundaries (Figure 16), along with the slopes as the land drops down south of Colton to the River Yare. Bryant's map of 1826 (Fig. 17) adds a few more roads and areas of woodland. The most significant of these additions is a new farm, labelled 'Brick Kiln Farm', just outside of the eastern boundary of the Site and still extant but now known as Greenacres Farm (see Fig. 1). Bryant's map shows the location of the brick kilns which evidently gave the farm its name a little distance to the north-west- probably within the boundary of the site. These kilns were presumably established in the early 19th century between the dates of the survey of Faden's and Bryant's maps.
- 6.3.4 There are three early estate maps which show parts of the site or immediately adjacent areas:
 - A map of Thomas Greene's map of his Marlingford estates, dated 1743 (Fig. 22; NRO ref. BR 276/1/949)
 - A map of Isreal Long's estate south of Colton, dated 1733 (Fig. 25; NRO ref. STA 875)
 - A plan of an estate on the marshes between Colton and Barford, c. 1800 (not illustrated; NRO ref. STA 875)
- 6.3.5 Comparison of the latter two maps with later Ordnance Survey maps shows reorganisation of the meadows along the River Yare, particular where woods were subsequently grown. The fields around Marlingford, however, appears largely unchanged, other than where the village developed from the later eighteenth century. All three however shows that the pattern of small, mostly rectangular enclosed fields was well established in the mid-eighteenth century.
- 6.3.6 Enclosure maps only survive for Marlingford and Colton (Figs 24 and 26; Kain, Chapman & Oliver 2003). There are tithe maps from Marlingford (1812, Fig. 23), Honingham (1839, Fig. 27), and `Easton (early 19th century, Fig. 28). All of these show



the Site covered in straight-side rectangular fields, typical of modern rather than medieval fields.

6.3.7 Ordnance Survey maps – from the First Edition (1885, 1886, 1887), Second edition (1907, 1908), provisional series (1957, 1959), and 1:10000 Series (1976, 1982) – show slow boundary loss, but no wholesale reorganisation (Figs 18-21). The site has plainly remained in arable cropping for the entire period covered by the available maps, and the basic land organisation has changed little. The main change has been to merge smaller enclosures to create larger fields. The brick kilns close to Greenacres Farm mapped by Bryant appear on the first, second and provisional edition OS mapping (at TG 0990 1093), within the site (labelled as 'brick works'/'works'). These works appear to have been most extensive at the time of first edition mapping, when six buildings appear to mapped, within a small area (c. 1ha) area close to the boundary of the site – whereas the latter two editions show two buildings. These buildings were no longer standing by the time of the 1:10,000 maps of the 1970s/1980s, although a small earthwork depression on the work's location is still indicated (Fig. 21).

Field boundaries

- 6.3.8 Comparing the early 19th century tithe maps for Honingham, Barford and Easton with the later 20th century Ordnance Survey maps, it is apparent that, while there has been loss of field boundaries within the Site, and amalgamation of fields, there has not been a reorganisation of the landscape. A handful of new field boundaries have been introduced, but only to subdivide larger old fields.
- 6.3.9 Unfortunately, the available maps only record boundaries, not how these boundaries were marked.

6.4 Historic Landscape Characterisation

- 6.4.1 A report on the character of Norfolk's historic landscape was compiled in 2009 (NLA 2009). The results for the study area can be usefully divided into two broad groups discussed in more detail below:
 - vegetation, recreation and mineral extraction, and
 - arable fields created through enclosure and the creation of field boundaries.
- 6.4.2 These areas are shown in Figs 3a and 3b.

Vegetation, leisure and mineral extraction

6.4.3 There are two areas of woodland classified by Natural England as Ancient Woodland (predating AD 1600): one (Harman Grove) covering 4.6 ha. to the north of the River Tud (outside the Site boundary) centred on TG 1280 1182, and another (Colton Wood, NHER 53501) of 20.8 ha. within the southern part of the Site, on the slopes above the River Yare, centred on TG 1148 0883.



- 6.4.4 There are two small areas of carr woodland: neither of them within the Site. They comprise 1.8 ha. on the River Tud and 4.6 ha. on the River Yare, both on the boundaries of the Study Area.,
- 6.4.5 There are 29 smaller areas of woodland planted between the 18th and 20th centuries. Most of these are on areas of sloping land around the Rivers Tud and Yare. By area, the bulk of this woodland lies to the north of the Rive Tud. Within the Site itself, there are just two small areas of woodland: one adjacent to the River Yare centred on TG 106 309 and the Grange Plantation centred on TG 1084 1102, east of Greenacres Farm, Honingham.
- 6.4.6 There are large areas of enclosed meadow along both rivers to the north and south of the Study Area. The only examples within the Site are in the shallow valley around TG 1281 0753, east of Greenacres Farm. This comprises as total of 10 ha. of land, containing a large water reservoir and a ditched stream along the base of the valley, flowing north into the Tud.
- 6.4.7 There is a large area southwest of the Site, south of the River Yare, used as a golf course (Barford Broom). The other small area of land used for leisure is the Recretion Ground at Barford, south of the site. There are also informal parklands at Marlingford Hall to the southeat of the site at TG 1277 0807, and north of the River Tud, east of Hall Farm, centred on TG 1131 1220.
- 6.4.8 Two areas within the Study Area have been characterised as areas of disused mineral extraction: one immediately southeast of the site boundary, south of Marlingford Road, at TG 1202 0929; the other on the edge of the Study area on the River Yare, south of Marlingford Hall centred on TG 1281 0753. The former is screen from the site by a belt of trees around around the edge of the quarry site.

Enclosure and boundaries

- 6.4.9 The Colton Enclosure Act was passed in 1801, Honingham in 1812; and Marlingford in 1861; there was no Enclosure Act for Easton. Enclosure focussed on commons, rather than common arable fields, and affected less than 15% of each parish (Tate & Turner (1978).
- 6.4.10 Piecemeal-type Parliamentary Enclosure is recorded by the Norfolk HLC program south of Honingham along the Barnham Broom Road (on Honingham Warren and Tuddenham Heath), as well as east and northeast of Barford (Barford Common) and on Marlingford Common. However, the bulk of the Study Area was enclosed by agreement, rather than by Acts of Parliament. In more than half of the field created by enclosure, there has been a loss of former boundaries.

6.5 Hedgerows

6.5.1 As noted above in Section 4.2, the Hedgerow Regulations identify four reasons that a hedge might be deemed historically important:



- the hedgerow marks the boundary or part of a boundary, of at least one historic parish or township existing before 1850
- the hedgerow incorporates or is associated with an archaeological feature in the list of Scheduled Monuments compiled by the Secretary of State under the Ancient Monuments and Archaeological Areas Act 1979
- the hedgerow marks the boundary of a pre-1600 estate or manor recorded at the relevant date in a Sites and Monuments Record or in a document held at that data at a Record Office
- the hedgerow is an integral part of a field system pre-dating the Inclosure Acts.
- 6.5.2 The only hedges within the Site that appear to qualify as historically important hedgerows all lie on current or former parish boundaries:
 - Roughly 100m on the parish boundary between Easton and Honingham between TG 12391 10867 and TG 12387 10758
 - Roughly 500m on the parish boundary between TG 12334 10392 and Hill Grove Planation at TG12206 09623 (Plate 4)
 - Roughly 600m between the former parishes of Marlingford and Colton from TG 11947 09076 and TG 12094 08512 on the River Yare.
- 6.5.3 There does not appear to be any evidence available to assess the historic importance of hedgerows within the Site based on the other three criteria. This is because:
 - there are no Scheduled Monuments within the Site
 - the NHER and the Norfolk Records Office do not list any estate maps predating 1600 that might show hedges demarcating estate boundaries.
 - there do not appear to be any areas within the Site which were subject to Parliamentary Inclosure Acts.

6.6 **Previous Archaeological Investigations**

6.6.1 Twenty-three separate Events are recorded in the Norfolk Historic Environment Record, although many more, especially relating to amateur fieldwalking/metal detecting, are recorded in the individual HER records. Events are shown in Fig. 15.

Building recording

6.6.2 Building recording took place at two sites within the Study Area, although neither lay within the site itself. Hollands Hill Farmhouse, Barnham Broom (ENF138285 in 2014, not mapped) to the southwest of the Site, and the post-medieval farm at Church Barn Farms, Honingham (ENF93735 in 2002, not mapped). Neither site report is accessible via the Archaeology Data Service (ADS).

Field-walking and metal detecting

6.6.3 Systematic Fieldwalking and Metal-detecting Survey by Norfolk Archaeological Unit at Longdell Hills, Easton, December 2001 (ENF92941)

©Oxford Archaeology Ltd



Geophysical survey

- 6.6.4 There are five geophysics surveys recorded in the NHER (although one, ENF142802 did not, in fact, take place because of access difficulties). Two survey areas lie within the Site on Honingthorpe Farm (ENF141316, ENF 139751). The others lie to the east of the site, in 45 ha. around Easton (ENF133925) and west of the site in 9.6 ha. at High House Farm, Colton (ENF128619). The results of the last two were unfortunately not accessible via the Archaeology Data Service, and the results are not included in the NHER.
- 6.6.5 The larger of the two surveys at Honingthorpe Farm, covering 18 ha (ENF141316), identified only weak parallel linear anomalies, consistent with modern agriculture. Other minor anomalies were attributed to discrete ferrous anomalies resulting from modern agricultural use, and natural geological features. The field was subsequently subject to evaluation trenching (ENF141317; see below).
- 6.6.6 The survey at the smaller site of 3.7 ha. (ENF139751) identified the ring ditch of a probable barrow previously know from aerial photographs. Three linear anomalies were also identified: one running north-south, and the other two running east-west, parallel to Grange Lane. The smallest linear anomaly corresponded to a crop mark, but the other two did not correspond to known field boundaries, trackways or cropmarks. The field was subsequently subject to evaluation trenching (ENF140392; see below).

Evaluation and excavation

- 6.6.7 Seven evaluations and two follow-up excavations are recorded in the NHER. Two locations lie within the Site, the remainder lie to the east, around Easton.
- 6.6.8 Thirty-three trenches were dug on at Honingthorpe Farm, north of Grange Lane (ENF140392) following geophysical survey (ENF139751) (Crowson 2016). This confirmed the presence of a bronze age barrow identified from aerial photographs and geophysical survey (NHER 12809). It also uncovered a Roman cremation in a truncated, inverted urn, 150m south-east of the barrow. The evaluation also found a number of boundary ditches on various alignments, probably Iron Age/Roman and medieval in date. A number of pits and postholes were also recorded around the barrow and the eastern boundary. Few artefacts were found, suggesting that the site had always lain outside settlement areas.
- 6.6.9 Sixty-three trenches were excavated in the field immediately to the east at Honingthorpe Farm (ENF141317), following geophysical survey (ENF141316). This evaluation was followed by an area excavation covering 4ha (ENF143621). As a whole, the work here uncovered:
 - concentrations of Neolithic flint and pottery, including material from pits
 - Early Iron Age occupation, in the form of dispersed an apparently isolated pits and postholes



- two extensive coaxial field systems, both possibly prehistoric. The alignment of the earlier (north-west to south-east/north-east to south-west) corresponded to cropmarks identified in fields to the east (and identified as Roman – a conclusion not supported by the trenching). The second, later field system was orientated north–south/east–west, with ditches running down to the River Tud. This second field system had not been identified in aerial photographs. Finds included a Late Iron Age brooch (possibly 1st century BC)
- two truncated cremations, one dating to the Early Roman period (c. AD 75–95).
- 6.6.10 Eight trenches were excavated in fields south of St Peter's Church, Dereham Road, Easton (ENF141431), on the eastern edge (outside) of the Site following geophysical survey (ENF133925) (Fairclough 2014). They produced pits, ditches and gullies – most containing no clear dating evidence. One pit did, however, contain a substantial amount of burnet plant remains, along with a large Late Bronze Age/Early Iron Age pottery sherd. Two of the ditches produced small amounts of Late Saxon pottery.
- 6.6.11 Evaluation of a large area in the north-western part of the Study Area at Longdells Hills Quarry (ENF92942, following on from geophysical survey ENF 92941) was followed by several phases of excavation and watching briefs between 2001 and 2006 (ENF97567, 97568, 103910, 137439; not mapped individually on Fig. 15) (Trimble 2002a, 2002b, 2004; Tatler 2004; Boyle 2004, 2006; Bates 2006). While the features recorded were not dense, they attested to long-term use of the river gravels. The main finds were:
 - Neolithic pits, and Neolithic material collected in tree throws
 - A cluster of postholes, containing Beaker pottery, along with a slot, which may represent a structure
 - Additional Beaker and Early Bronze Age pits
 - Early Iron Age occupation, including pits, postholes and a gully. These may be part of a settlement which extended over 100m, with isolated features more widely scattered. Features excavated in the occupation area included possible ritual deposition of pottery into pits
 - An Iron Age structure, along with Iron Age postholes
 - Cremation burials, undated but probably prehistoric
 - A gully containing early Roman pottery (1st and 2nd century AD).
 - Numerous pits rich in burnt material possibly for charcoal making. Some of these are dated to the middle ages, but the date of most is uncertain.
 - Ditches, probably agricultural land divisions most are undated, but some are post-medieval.

6.7 Palaeolithic (500,000 – 10,000 BC)

- 6.7.1 Palaeolithic records in the NHER are shown in Fig. 4.
- 6.7.2 There are two Palaeolithic findspots in the Study Area both of Lower or Middle Palaeolithic date one on the River Yare, and another on the slopes immediately above it. A Palaeolithic core flake (NHER 17926) was found in 1981 at TG 1240 0805



while digging a fishpond. Fieldwalking in 1987 at TG 1245 0914 recovered a large Palaeolithic flint flake (NHER 23859).

1

6.8 Mesolithic (10,000 – 4,000 BC)

- 6.8.1 Mesolithic records in the NHER are shown in Fig. 5.
- 6.8.2 Mesolithic activity is limited to two areas, both immediately adjacent to rivers. The clayland soils, which cover the bulk of the Study Area appear to have been little in this period.
- 6.8.3 On the north bank of the River Tud fieldwalking between 1980 and 1983 recovered two large assemblages of Mesolithic or early Neolithic worked flints at two neighbouring sites (NHER 16389, 16390). Together, around 400 objects were found, including scrapers, a worked knife, blade cores, over 100 blades and 250 small flakes. Early Neolithic bowl pottery was also recovered. Immediately to the north, fieldwalking in 1984 uncovered two Mesolithic flakes (NHER 23429) at TG 121 117.
- 6.8.4 In the south of the study area, by the River Yare, fieldwalking in 1979 uncovered a Mesolithic tranchet axehead (NHER 19736) at TG 130 082.

6.9 Neolithic (4,000 – 2,200 BC)

- 6.9.1 Neolithic records in the NHER are shown in Fig. 6.
- 6.9.2 Neolithic activity is concentrated along a corridor 1km along each the two rivers in the Study Area, although a handful of findspots are found on the ridge between.
- 6.9.3 A possible Neolithic long barrow (NHER 13357) has been identified from cropmarks in aerial photographs at TG 1271 0846, south of the River Yare. It measures approximately 31m long and 17m wide.
- 6.9.4 Eight Neolithic axes have been found in the Study Area. All were close to the rivers, other than the flaked flint axehead (NHER 8872) found west of Manor Farm, Colton (TG 098 098). The remainder consisted of:
 - a polished dolerite axe (NHER 7809) at TG 129 110
 - a polished axehead (NHER 37116) at TG 0986 1117
 - a polished axehead (NHER 40994) at TG 13156 09212 during excavation of an air raid shelter found in 1939/1940
 - a polished axehead (NHER 7302) at TG 0960 1170
 - a polished axe (NHER 7815) found in the River Tud at TG 1020 1163.
 - part of a polished axehead, along with worked flints (NHER 17937), found in 1981 and 1983 during fieldwalking at TG 1165 1179
 - an iron-stained flint implement (NHER 9249) possibly one side of a broken flint axe was found at TG 1152 0786.
- 6.9.5 Other Neolithic tools found include:



- a flint axe or pick (NHER 15898), found on the surface of a field at TG 1262 1069 in 1979.
- a blade (NHER 9238), described as a 'javelin head' or 'dagger blade' was found in ploughed land in 1960 at TG 1029 0943.
- a plano-convex flint knife (NHER 23859) was found in fieldwalking at TG 1245 0914 in 1987.
- a dagger or discoidal knife fragment (NHER 36098) was found during metal detecting at TG 13 11 (This may be either Late Neolithic to Early Bronze Age).
- 6.9.6 Excavations at the Longdell Hills gravel quarry at TG 14 11 between 2002 and 2008 uncovered later Neolithic or Early Bronze Age pits containing pottery as well as Neolithic material deposited in a tree throw (NHER 36414).
- 6.9.7 The overwhelming majority of material dating to the Neolithic found in the Study Area consists of worked flints, most of which was found in campaigns of fieldwalking in 1978 –1980 and 1985–1988. The earlier fieldwalking classified most worked flint as 'Neolithic to Bronze Age'; subsequent work has been more specific in dating.

| NHER no. | Description | Location | Year found |
|----------|---|--------------|------------|
| 13976 | A dozen Neolithic to Bronze Age worked flints | TG 128 084 | 1978 |
| 17163 | Neolithic flints, including two cores | TG 1211 1183 | 1979, 1983 |
| 19736 | Worked flints, including a chopping tool, cores, scrapers and blades | TG 130 082 | 1979 |
| 16308 | A Neolithic or Bronze Age scraper | TG 1330 1104 | 1979 |
| 19743 | A Neolithic or Bronze Age scraper | TG 1240 0856 | 1978 |
| 17038 | Prehistoric worked flints | TG 1212 1073 | 1979 |
| 19743 | Neolithic to Bronze Age flints, including flakes, scrapers, a borer and a pick-end | TG 1240 0856 | 1978 |
| 19745 | Neolithic to Bronze Age worked flints, including flakes, a core, a scraper and a possible notch | TG 128 086 | 1978 |
| 19755 | Neolithic to Bronze Age worked flints including forty-one flint flakes, three scrapers and four blades | TG 125 104 | 1979 |
| 19969 | Neolithic to Bronze Age worked flints, including flakes, cores, blades and two Neolithic axe rough- out fragments | TG 135 099 | 1980, 1984 |
| 19986 | Neolithic to Bronze Age worked flints, including a flake, two scrapers and a blade | TG 125 084 | 1979 |
| 19987 | Neolithic to Bronze Age worked flints, including flakes, blades and a core | TG 1251 0806 | 1978 |
| 20008 | Neolithic to Bronze Age worked flints, including twenty-five flakes, three scrapers, three borers, one point, one blade | TG 11 10 | 1980 |
| 20009 | Neolithic to Bronze Age worked flints, including a polished axehead, flakes, scrapers and blades | TG 120 107 | 1980 |
| 20010 | Neolithic to Bronze Age worked flints, including flakes and a scraper | TG 122 104 | 1980 |

6.9.8 Finds of worked flint classed as 'prehistoric' or 'Neolithic to Bronze Age' include:



| 20011 | Neolithic to Bronze Age worked flints, including flakes and blades | TG 1238 1045 | 1979 |
|-------|--|--------------|-----------|
| 20015 | Neolithic to Bronze Age worked flints, including flake and scraper | TG 133 100 | 1980 |
| 23427 | Neolithic flint | TG 1260 1196 | 1984 |
| 25204 | A Neolithic flint scraper and blade | TG 0972 0773 | 1987 |
| 25205 | A retouched Neolithic flake | TG 10 07 | 1985–1987 |
| 25215 | Neolithic flakes and scrapers | TG 104 083 | 1985–1987 |
| 25234 | A Neolithic flint flake and a scraper | TG 11 08 | 1985–1987 |
| 25217 | A Neolithic flint flake and a scraper | TG 10 07 | 1985–1987 |
| 25236 | A Neolithic flint blade | TG 1172 0831 | 1985–1987 |
| 25702 | Neolithic flint | TG 131 112 | 1986 |
| 36671 | Three Neolithic flints, including two flake knives | TG 1177 1102 | 2001 |
| 60470 | A Neolithic retouched flake | TG 11 11 | 2015 |
| 23425 | Unspecific Neolithic materials | TG 1182 1203 | 1981 |
| 23429 | Neolithic worked flint | TG 121 117 | 1984 |
| 19418 | A scatter of undated prehistoric flint flakes | TG 1030 1112 | 1983 |
| 20662 | Undated prehistoric flint flakes | TG 1232 0904 | 1979 |
| 25216 | Undated prehistoric flint flake | TG 1049 0835 | 1981 |
| 25238 | Undated prehistoric flint scrapers | TG 1208 0791 | 1985–1987 |
| 29040 | Undated prehistoric flint flakes | TG 1276 1100 | 1991–1992 |
| 29041 | One undated prehistoric flint flake | TG 1280 1100 | 1991–1992 |
| 29042 | One undated prehistoric flint flake | TG 1290 1100 | 1991–1992 |
| 20663 | Undated prehistoric flints | TG 1223 0881 | 1979 |
| 20664 | Undated prehistoric flints | TG 1248 0868 | 1979 |
| 25220 | Undated prehistoric flints | TG 103 076 | 1979 |
| 32858 | Undated prehistoric flints and pottery | TG 1398 1092 | 1979 |

6.10 Bronze Age (2,200–800 BC)

- 6.10.1 Bronze Age records in the NHER are shown in Fig. 7.
- 6.10.2 As noted above, worked flint in the NHER has generally been classed as either 'prehistoric' or 'Neolithic to Bronze Age'. This has all been described in the previous section, although some of it is doubtless Bronze Age in date. As noted, worked flint is mostly concentrated along the two river corridors. The remaining material which can be more confidently assigned to the Bronze Age is mostly concentrated along the river corridors although there is a barrow cemetery on the plateau.
- 6.10.3 Excavations at the Longdell Hills gravel quarry at TG 14 11 between 2002 and 2008 uncovered a number Bronze Age features (NHER 36414). These included:
 - a cluster of pits and possible post-holes containing Beaker pottery
 - a posthole and slot, possibly representing remains of a structure
 - pits, postholes and a gully parts of a structure or settlement dating to the Late Bronze Age to Early Iron Age.



- 6.10.4 Immediately to the south of these excavations, a Watching Brief in 1991–1992 on the Norwich Southern Bypass recorded several pits at TG 138 110, one of which contained Bronze Age pottery (NHER 25703).
- 6.10.5 A burnt mount and spread of burnt flint dark earth (NHER 17930), as well as two flint flakes were found at TG 1214 0812. A second spread of prehistoric burnt flints (NHER 33050) interpreted as a potential burnt mound was found at TG 131 097 in 1995. These monuments are rarely closely dated, and have a long history. Here is it has been assigned to the Bronze Age.
- 6.10.6 Four circular cropmarks (NHER 12809) possibly mark a round barrow cemetery, northeast of Colton. These would date to the Early or Middle Bronze Age. Very slight earthworks of the barrows now remain. Individual barrows are located at TG 1140 1061, TG 1150 1065 and TG 1178 1052. A fourth ring ditch (NHER 12808) is 700m to the northeast. There are further cropmarks of one and possibly two ring ditches (NHER 53679) at TG 1235 1091, west of Easton. Geophysical survey and trial trenching has confirmed the presence of one barrow north of Glebe Lane (the rest of the barrowfield was deliberately avoided).
- 6.10.7 An evaluation south of St Peter's Church, Easton, in 2014 (NHER 61656) uncovered a pit containing a sherd of Late Bronze Age or Early Iron Age pottery, along with several undated ditches and gullies.
- 6.10.8 The superficial geology from which all of the settlement and barrows above has been excavated consists of sands and gravels of the Sheringham Cliffs formation, rather than the heavier diamicton of the Lowestoft formation. This may in particular explain the position of the barrows north of Glebe Lane (NHER 12809), which are otherwise not visible from either river, where all of the other Bronze Age activity is concentrated.
- 6.10.9 In 1994, a metal detectorist found part of a Late Bronze Age copper alloy hammer (NHER 31987) at TG 12 08 near the River Yare. A second fragment of copper alloy hammer (NHER 39904) was found in 2003 at TG 09 08, 2.7m west of the first piece.
- 6.10.10 Metal detecting before 2000 found fragments of two Late Bronze Age socketed axe heads (NHER 20008) at TG 11 10. Metal detecting in 2000 found a well-preserved Early Bronze Age flat axehead (NHER 35798) in the south-eastern corner of the Study Area by the River Yare.
- 6.10.11 Additionally, the Portable Antiquities Scheme (PAS) reports the butt end of a Middle Bronze Age palstave found by the River Tud near Honingham (PAS database reference NMS-AE46B4).

6.11 Iron Age (800 BC – AD 43)

6.11.1 There is very limited evidence for Iron Age activity within the study area. Sites in the NHER are shown in Fig. 8.



- 6.11.2 The most notable Iron Age find from within the Study Area, on the north-eastern edge of the Site Over was the discovery of the 'Honingham Iron Age coin hoard' in 1954. Excavations here found c. 100 Icenian coins buried in a pottery vessel, while a further c. 200 coins were found in the immediate surrounding area. The hoard appears to have been buried after AD 45 (and possibly during the Boudican Revolt of AD 60/61).
- 6.11.3 Excavations at the Longdell Hills gravel quarry at TG 14 11 between 2002 and 2008 uncovered a number of Iron Age features (NHER 36414). These included:
 - An Early Iron Age occupation site, including pits, postholes, linear ditches and undated cremation burials. This activity spreads over at least 100m
 - An Iron Age structure 'perhaps used seasonally or for hunting'
 - Charcoal pits
 - pits containing apparently ritual depositions of pottery
 - Undated ditches for landscape division (probably late prehistoric)
- 6.11.4 Evaluation trenches on two sites at Honingthorpe Farm (ENF140392, ENF141317; see Fig. 15) in the centre of the Site identified isolated pits dating to the Early Iron Age, as well as two ditched field systems, probably dating to the Iron Age (one presumably Middle Iron Age, and a later on a north-south alignment dating to the Late Iron Age). These evaluations also recovered a Late Iron Age brooch, possibly dating as early as the 1st century BC. The lack of finds from both evaluations suggests this area lay well away from settlement activity.
- 6.11.5 An undated burnt area (NHER 29046) was recorded in a watching brief at TG 1366 1103 in 1991-92. It was interpreted as a potential prehistoric hearth. In light of the burnt pits dating to the Iron Age found nearby at the Longdell Hills gravel quarry, these have been tentatively assigned to the Iron Age here.
- 6.11.6 Fieldwalking in 1981–1984 recovered a small number of Iron Age sherds:

| NHER no. | Description | Location | Year found |
|----------|---|--------------|------------|
| 16390 | A sherd of Late Iron Age/Early Roman pottery | TG 1216 1211 | 1981–1983 |
| 17163 | Sherds of sand-gritted pottery, interpreted as Iron Age | TG 1211 1183 | 1981–1983 |
| 23429 | Sherds of Iron Age pottery | TG 121 117 | 1984 |

6.12 Romano-British Period (AD 43–410)

6.12.1 Roman period sites in the NHER are shown in Fig. 9.

Excavated evidence

- 6.12.2 Excavations at the Longdell Hills gravel quarry at TG 14 11 between 2002 and 2008 uncovered a number Roman features (NHER 36414). These included:
 - A Roman gully containing 1st to 2nd century pottery
 - A Roman coin



- 6.12.3 An undated road (NHER 9275)—possibly Roman—was excavated north of Marlingford in 1971 at TG 131 098. It consisted of a hard packed road surface with flanking ditches. The road surface comprised 9 inches (c. 25cm) of sand, loam and gravel, overlying a 15 inches (c.40cm) of hard-packed gravel and sandy clay.
- 6.12.4 Three Roman cremations were excavated in two evaluations on Honingthorpe Farm, within the Site (ENF140392 and ENF141317; not mapped recorded as findspots/monuments see Fig. 15 for location). These were close to the Bronze Age barrow cemetery, and suggest these monuments continued to be a focus of funerary activity.

Coins

- 6.12.5 Most of the Roman coins found in the Study Area were found along the river corridors– but there are a few find spots on the claylands south of Colton. None were found within the Site itself.
- 6.12.6 A hoard of 4,000 Roman copper-alloy coins (NHER 7814) was unearthed in a large pot in Easton parish in 1851. The coins were deposited around AD 340.

| NHER no. | Description | Location | Year found |
|----------|--|--------------|------------|
| 16099 | A copper alloy coin (House of Constantine, minted AD 324 –330) | TG 10 11 | 1980 |
| 28859 | A coin of Domitian (minted AD 81–96) | TG 10 09 | 1992 |
| 25767 | Nine Roman coins (silver and copper alloy) | TG 08 11 | 1990 |
| 24220 | An unidentifiable sestertius | TG 10 08 | 1986–1987 |
| 16308 | An undated Roman copper alloy coin | TG 1330 1104 | 1991–1992 |
| 29043 | Several copper alloy Roman coins | TG 13 11 | 1991–1992 |
| 29415 | A copper alloy Roman coin | TG 10 08 | 1993 |
| 58436 | A Roman coin | TG 09 12 | 2013 |
| 29418 | A Roman coin | TG 10 09 | 1993 |
| 28684 | A Roman coin (AD 113–117) | TG 11 11 | 1991–2015 |
| 29711 | A Roman coin | TG10 09 | 1993 |
| 58435 | two copper alloy coins (AD 69–260, 159–160) | TG 09 12 | 2013 |

6.12.7 The following Roman coins were found by metal detectorists in the Study Area.

6.12.8 A Roman coin (NHER 9280) was also found at St Andrew's Church, Colton, although the circumstances of the find are not recorded. Given that it was found at the church, it may well have been redeposited from elsewhere.

Metal detecting finds

6.12.9 In addition to coins, the following metal objects – most of them copper alloy – were found in the Study Area. None were found in the Site itself.

| NHER No. | Description | Location | Year found |
|----------|-------------|----------|------------|
| | | | |



| 25767 | an enamelled horse mount and an enamelled T- shaped brooch (mid-1st to mid-2nd century AD), as well as 9 Roman coins, described above | TG 08 11 | 1990 |
|-------|---|--------------|---------------|
| 58435 | brooch (1st century AD) along with two copper alloy coins (listed above) | TG 09 12 | 2013 |
| 29711 | an enameled Roman seal box lid (2nd or 3rd centuries AD) and a coin (listed above) | TG 10 09 | 1993 |
| 25966 | a Roman buckle or terret and an enameled brooch plate (2nd century AD) | TG 10 09 | 1990 |
| 29418 | a copper-alloy cosmetic mortar, along with a coin (noted above) | TG 10 09 | 1993 |
| 28684 | a cooper-alloy cosmetic mortar, a brooch (AD 150–300), a possible mount, along with a coin (described above) | TG 11 11 | 1991– 2015 |
| 25236 | an unidentified Roman copper-alloy object | TG 1172 0831 | 2012 |

6.12.10 The following other finds have been recovered during surface collection/fieldwalking. The only findspot within the Site itself is NHER 15898 – a small assemblage of Roman pottery.

Fieldwalking

| | 5 | | |
|----------|---|--------------|------------|
| NHER no. | Description | Location | Year found |
| 16390 | Roman bow brooch | TG 1216 1211 | 1983 |
| 15898 | Three fragments of Roman pottery and a Spanish | TG 1262 1069 | 1979 |
| | Roman amphora handle | | |
| 9244 | Pieces of amphora | TG 1281 0956 | 1953 |
| 24220 | a scatter of Roman pottery and roof tile (3rd and | TG 10 08 | 1986–1987 |
| | 4th centuries AD), an unidentifiable sestertius | | |
| | (noted above) and a knife. | | |
| 25237 | fragments of Roman pottery | TG 119 078 | 1986–1987 |
| 25231 | fragments of Roman pottery | TG 1098 0785 | 1985–1987 |
| 25218 | fragments of (possible) Roman pottery | TG 1003 0803 | 1986–1987 |
| 25702 | Roman pottery sherds | TG 131 112 | 1986 |
| 29819 | a small number of Roman pottery sherds | TG 1152 0806 | 1993–1995 |
| 31149 | a small number of Roman pottery sherds | TG 1058 0820 | 1994–1995 |
| 31150 | A Roman pottery sherd | TG 11 07 | 1994–1995 |
| 23425 | Unspecified 'Roman materials' | TG 1182 1203 | 1981 |
| | • | | |

6.13 Anglo-Saxon (AD 410 – 1066)

- 6.13.1 Anglo-Saxon records in the NHER are plotted in Fig. 10.
- 6.13.2 There is very little material dating to the Early Saxon period, and it is all confined to two distinct locations: north of the Tud on the Taverham Road around TG120 312 (NHER 16390, 17163, 17937), and south of the Site, on the River Yare, around TG 105 084 (NHER 24220, 29415).

©Oxford Archaeology Ltd



- 6.13.3 Most of the Middle Saxon finds are poorly-dated metalwork, which may also date to the Late Saxon period. Finds of Ipswich ware sherds are limited to north of the Tud (NHER 17937) and south of the Yare (NHER 29819), outside the Site.
- 6.13.4 Most of the securely-dated Late Saxon finds come from around Barford (NHER 24220, 25205, 25217, 25230, 25231, 25232, 25222), including a concentration of Late Saxon Thetford Ware. Individual finds have also been found in Colton and Marlingford parishes, outside the Site (NHER 20858, 36242, 23859).
- 6.13.5 Only four Middle or Late Saxon metal objects (two pins, a strap end, and a stirrup) have been found within the Site (NHER 20008, 56180, 60470).

Excavated material

6.13.6 An eight-trench evaluation in 2014 at TG 1301 1080 (ENF 14131) uncovered two ditches containing Late Saxon pottery (NHER 61656).

Fieldwalking, metal detecting and stray finds

- 6.13.7 A fragment of worn lava quern (NHER 29818) was found at TG 1031 0189 in 1993. This material was used through the Roman period as well as in Anglo-Saxon and medieval times.
- 6.13.8 All other finds dating from the Anglo-Saxon period were recovered in field walking and metal detecting.

| 0.10.0 | | |
|----------|---|----------|
| NHER No. | Description | Location |
| 24220 | an Early Saxon cruciform brooch, a kidney-shaped buckle, and a fragment of a disc brooch | TG 10 08 |
| 29415 | an early Saxon brooch | TG 10 08 |
| 25767 | Middle Saxon strap fitting and a Late Saxon Strap fitting | TG 08 11 |
| 20008 | a Middle or Late Saxon pin | TG 11 10 |
| 60470 | One or two Middle or Late Saxon pins | TG 11 11 |
| 29708 | a set of Middle or Late Saxon tweezers | TG 11 11 |
| 29711 | a Middle or Late Saxon copper alloy balance arm | TG 10 09 |
| 29418 | a Viking trefoil brooch and a Late Saxon strap fitting | TG 10 09 |
| 56180 | a Middle to Late Saxon silver strap end and a Late Saxon copper alloy stirrup terminal | TG 11 10 |
| 25205 | a Late Saxon stirrup strap mount | TG 10 07 |
| 20858 | a Late Saxon copper alloy strap end (10th century) | TG 10 09 |
| | | |

6.13.9 Metal-detecting finds date from the mid-1980s through to 2015.

- 6.13.10 The Portable Antiquities Scheme also lists a decorated silver strap end (NMS-E8D074) dating to the Middle or Late Saxon period (AD 750–1000) from Honingham parish.
- 6.13.11 Fieldwalking and casual finds were all recovered during the 1980s. Finds and scatters recovered within the Study Area are:

| NHR No. | Description | Location |
|---------|--|--------------|
| 16389 | several possibly Early Saxon handmade pottery sherds | TG 1194 1176 |

©Oxford Archaeology Ltd



| Honingnam Inorpe New | Settlement | 1 |
|----------------------|--|--------------|
| 16390 | one possibly early Saxon handmade pottery sherd | TG 1216 1211 |
| 17163 | Early Saxon pottery sherds, a Late Saxon rim sherd | TG 1211 1183 |
| 29819 | one Middle Saxon Ipswich ware sherd | TG 1152 0806 |
| 17937 | one Middle Saxon Ipswich Ware sherd | TG 1165 1179 |
| 25217 | Late Saxon Thetford Ware | TG 10 07 |
| 25222 | a fragment of Late Saxon Thetford Ware | TG 1080 0765 |
| 25230 | fragments of Late Saxon Thetford Ware | TG 1089 0789 |
| 25231 | fragments of Late Saxon Thetford Ware | TG 1098 0785 |
| 25232 | fragments of Late Saxon Thetford Ware | TG 1095 0781 |
| 36242 | sherd of late Thetford ware (possibly 12th century) | TG 1110 0975 |
| 52526 | Late Saxon pottery sherds | TG 13 11 |
| 23859 | a single Late Saxon pottery rim sherd | TG 1245 0914 |
| 24220 | one sherd of Early Saxon pottery, one sherd of Late Saxon Thetford ware | TG 10 08 |
| 25235 | Medieval pottery sherds | TG 1159 0838 |
| | | |

6.14 Medieval Period (AD 1066–1550)

6.14.1 Medieval sites in the NHER are shown in Fig. 11. By the medieval period, the archaeological evidence is clearly strongly related to the existing settlement pattern and parish boundaries, and so this section is organised by parish.

Honingham

- 6.14.2 St Andrew's Church, Honingham (NHER 7823) is medieval in origin (14th and 15th century), but was much restored in the 19th century. The font dates from the 14th century, as do some of the windows; tower dates to the 15th century. The church is isolated and is located over 1 kilometre to the east of the modern village centre.
- 6.14.3 The Honingham parish website (<u>http://honinghampc.norfolkparishes.gov.uk/</u> <u>category/village-history/</u> 8 August 2013) says, "At one time the village had been situated around the church – evidence of this came to light when the A47 was straightened and the digging revealed foundations of buildings." The A47 bypass was built in the 1980s, but there is no record of any archaeological finds during its construction.
- 6.14.4 There are the earthwork remains of a possible medieval toft (NHER 28552) west of Church Farm, Honingham at TG 1197 1132. The remains include platforms and ditched enclosures, with a watercourse to the south.
- 6.14.5 Fieldwalking and metal detecting have recovered the following materials within the parish. The bulk of it comes from the north-east corner of parish, north of the River Tud; only five findspots are located within the Site (NHER 7818, 17038, 20008, 20010, 60470).

| NHER No. | Description | Location |
|----------|--|----------|
| 28684 | medieval coin, 15th to 16th century buckle fragment, and a medieval/post-medieval button | TG 11 11 |
| | | |



| Honingham Thorpe New Settlement 1 | | |
|-----------------------------------|---|--------------|
| 28147 | copper alloy brooch and a buckle (14 th century) | TG10 11 |
| 60470 | copper alloy jetton and buckle | TG 11 11 |
| 25701 | late medieval vessel foot (copper alloy) | TG 12 11 |
| 16390 | medieval thimble | TG 1216 1211 |
| 17937 | medieval sherds and medieval buckles | TG 1165 1179 |
| 7818 | medieval pottery and metalwork (including a lead wheel). | TG 10 11 |
| 20008 | harness pendant, three medieval pottery sherds | TG 11 10 |
| 16389 | medieval pottery sherds, including green-glazed Grimston | TG 1194 1176 |
| | ware | |
| 17163 | medieval pottery (29 sherds including green glazed) | TG 1211 1183 |
| 17038 | medieval pottery sherds | TG 1212 1073 |
| 23429 | medieval pottery sherds | TG 121 117 |
| 20010 | one medieval sherd | TG 122 104 |
| 23427 | one medieval sherd | TG 1260 1196 |
| 23425 | unspecified medieval finds | TG 1182 1203 |
| | | |

Easton

- 6.14.6 St Peter's Church, Easton (NHER 7827) is located at TG 1300 1097. The oldest parts of the church are Norman, dating to the late 12th century, with 13th century extensions. The tower collapsed in 1778, and was replaced with a bellcote (demolished 1977). The church was restored in 1883.
- 6.14.7 A medieval cross (NHER 7819) is believed to have stood on the Green at TG 1335 1124, at the corner of Dog Lane and Church Lane, Easton. There is currently a large mass of oval flints set in concrete at the spot.
- 6.14.8 Immediately to the east of the cross, at TG 1325 1126, are cropmarks of small rectangular ditched enclosures (NHER 54359) These are presumably medieval or post-medieval plot divisions.
- 6.14.9 Excavations at the Longdell Hills gravel quarry 36414 at TG 14 11 between 2002 and 2008 uncovered a number of medieval charcoal pits.
- 6.14.10 Most of the finds found in the parish are located within 500m of the village core:

| NHER No. | Description | Location |
|----------|---|--------------|
| 17938 | medieval coin, Henry IV (?), minted in York | TG 1304 1082 |
| 29045 | silver coin | TG 1348 1100 |
| 29043 | silver medieval coin and rim of a copper alloy vessel | TG 13 11 |
| 35785 | two fragments of a copper alloy cooking vessel | TG 13 11 |
| | (13th – 16th century) | |
| 34885 | a large, square copper alloy buckle plate | TG 13 11 |
| 29044 | copper alloy belt or sword fitting | TG 13 11 |
| 25702 | medieval sherds | TG 131 112 |
| 52526 | medieval pottery sherds | TG 13 11 |
| | · · · | |



East Tuddenham

- 6.14.11 Remains of ridge and furrow (NHER 30408) is visible in infra-red aerial photographs in East Tuddenham parish at TG 0932 1160.
- 6.14.12 Metal detectorists found a silver coin and ceremonial object, and copper alloy strap fitting and harness (NHER 25767) at TG 08 11 in 1990.

Colton

- 6.14.13 St Andrew's Church, Colton (NHER 9280) was constructed mostly between 1300 and 1500, but has been substantially restored. The building contains a 14th century wall painting. It is located at TG 1044 0932. The building is a Grade II* listed. The NHER also notes that a Norman tile is reported to have been found at the Church.
- 6.14.14 All of the other medieval finds mostly coins in the parish have been found by metal detectorists.

| NHER no. | Description | Location |
|----------|--|----------|
| 28282 | medieval coin (Edward I penny, 1279) | TG 10 09 |
| 28858 | silver medieval coin (Edward I, 1302–1310) | TG 10 09 |
| 29711 | silver coin (Edward III), medieval coins | TG 10 09 |
| 29418 | silver coin, copper alloy ring and lead button | TG 10 09 |

Marlingford

- 6.14.15 St Mary's Church, Marlingford (NHER 9281) is built in the Decorated style (AD 1250–1350). It has a Norman doorway and the font is 13th century Purbeck marble. The chancel and north aisle are 19th century. It is a Grade II* listed building.
- 6.14.16 The medieval moated site of Old Hall at Marlingford (NHER 9245) is located at TG 126 083, in woodland, adjacent to the church. The moat is recorded at 'perfectly square', with water still in the north and east arms.
- 6.14.17 A further possible medieval moat (NHER 18262) has been recorded at TG 12 08, east of Marlingford Hall. It may be the site of a former hall. Metal detecting and fieldwalking recovered pieces of 14th and 15th century pottery and other medieval finds, including undated lead waste, a bronze handle, a rim fragment from a small copper alloy cauldron and a possible copper alloy casket mount.
- 6.14.18 A third possible medieval moat (NHER 23878) is located at TG 1295 0814 in Marlingford. It survives as earthworks, as well as cropmarks and soilmarks visible in aerial photographs. The site may also be a post-medieval fishpond or decoy pond associated with Marlingford Hall to the west or Old Hall to the northwest.
- 6.14.19 All four sites lie close together around the ford on the River Yare, around a kilometre from the centre of the modern village.

©Oxford Archaeology Ltd



6.14.20 The only other medieval finds within the Study Area in Marlingford parish consist of a 15th century Raeren jug (NHER 17553), imported from the Rhineland, found at TG 1306 0916, and medieval pottery sherds (including one Grimston green-glazed sherd) (NHER 24156) at TG 1277 0891. Both sites are in the modern village, some distance from the church and hall.

Barford

- 6.14.21 St Botolph's Church, Barford (NHER 9282) is located at TG 1069 0799. It is early medieval in origin, possibly Norman in date. It has a late Norman chancel and the current 14th century tower may encase an earlier Norman one. The nave was rebuilt in the 15th century, the south porch added in the 16th century, and the roof replaced in the 19th century. The building was repaired and restored in the 19th and 20th centuries.
- 6.14.22 Hollands Hill (NHER 33546) is a Grade II listed late medieval timber framed house at TG 0966 0799. An upper floor was inserted in the 16th or 17th century, and a parlour extension added in the 18th century. An associated barn may date to the 17th century, with 19th century additions.
- 6.14.23 A large number of findspots deriving from fieldwalking and metal detecting are recorded in the parish. All of these are located to the south of Site's southern boundary:

| NHER No. | Description | Location |
|----------|---|--------------|
| 25234 | one medieval coin (AD 1199 – 1216), medieval and Late | TG 11 08 |
| | medieval/Transitional pottery, and a large sheet of | |
| | medieval/post-medieval lead | |
| 29415 | copper alloy coin weight, jettons, buckle and strap fitting | TG 10 08 |
| 25236 | a medieval brooch, a medieval harness mount, a medieval | TG 1172 0831 |
| | buckle, and a medieval to post medieval trade weight | |
| 31150 | lead alloy brooch, with intact pin | TG 11 07 |
| 60739 | Medieval scabbard chape | TG 11 07 |
| 24220 | one sherd of Grimston green-glazed and three unglazed sherds, | TG 10 08 |
| | as well as a fragment of an Edward I long cross penny | |
| | (1272/1273), and iron knife, a possible sword-belt fitting and a | |
| | 14th-15th century belt hook | |
| 25218 | medieval sherds, and silver coin (AD 1204 – 1209) | TG 1003 0803 |
| 25205 | medieval sherds, three medieval coins (AD 1200 – 1204, 1280 – | TG 10 07 |
| | 1281, and c. 1300) and a strap end | |
| 29819 | rim and body-sherds of unglazed bowl, and glazed Grimston ware sherds | TG 1152 0806 |
| 19552 | fragment of medieval green-glazed jug | TG 1137 0767 |
| 25231 | medieval sherds 12th to 14th centuries, Late Medieval/ | TG 1098 0785 |
| | Transitional ware | |
| 25221 | fragment of late medieval/transitional ware | TG 1040 0772 |
| 31149 | medieval unglazed pottery sherds | TG 1071 0823 |
| | | TG 1080 0820 |
| | | TG 1037 0812 |



| | | TG 1061 0812 |
|-------|-----------------|--------------|
| | | TG 1041 0814 |
| 25219 | medieval sherds | TG 101 076 |
| 25204 | medieval sherds | TG 0972 0773 |
| 25213 | medieval sherds | TG 1008 0849 |
| 25214 | medieval sherds | TG 1027 0846 |
| 25232 | medieval sherds | TG 1095 0781 |
| 25233 | medieval sherds | TG 1106 0781 |
| 25230 | medieval sherds | TG 1089 0789 |
| 17928 | medieval sherd | TG 1223 0802 |
| | | |

6.15 Post-Medieval Period (AD 1550–1900)

- 6.15.1 While there are many post-medieval sites reported in the NHER, only three are located within the Site itself, along the northern boundary in Honingham parish. These record finds of pottery from fieldwalking (NHER 17038) and stray metal-detected finds on two fields (NHER 7818, 60470).
- 6.15.2 Post-medieval sites listed in the NHER are shown in Fig. 12.

Honingham

- 6.15.3 Honingham Hall (NHER 7821), located 1.2 kilometres north of the church (TG 1121 1235), was constructed in 1605 and remodelled in the 19th century. The building was demolished in 1967. The house itself was built in an E-shape plan. Associated with it were stables, an icehouse, a walled yard and gardens, and farm buildings. Around the hall is a large landscaped park (NHER 44183). Also in the grounds is a post-medieval hydraulic ram (NHER 7824) at TG 1117 1182.
- 6.15.4 On the edge of the park, a 19th century round brick building with a conical roof (NHER 12611) at Hall Farm (TG 1085 1209) may have been a game larder or the sole example of an oasthouse in Norfolk.
- 6.15.5 Immediately north-east of the church at TG 11759 11330, Church Farm (NHER 37298) dates to the 17th and 18th centuries. The farmhouse is built of brick and flint. The associated farm, buildings date from the 18th century onwards (including a 20th century Nissan hut). One of the 18th century barns is built on 16th or 17th century walls.
- 6.15.6 Fieldwalking in a field north-east of Church Farm recovered post-medieval pottery (NHER 17163, 23429). Metal detecting in fields east of the Church recovered a postmedieval copper alloy spur (NHER 28684), and copper alloy clapper bell and weight (NHER 60470). Fieldwalking within the Site, south east of the church at TG 1212 1073, recovered post-medieval pottery, including a sherd of Staffordshire combware moulded plate rim.

¹



- 6.15.7 Within the village of Honingham, there are several current and former post-medieval buildings listed in the NHER:
 - A 17th-century timber-framed and thatched building (HER 12794) stood in the site of Honingham's Village Farm. It had been clad in brick during the 19th century, and was demolished in the 1970s (TG 1046 1170)
 - A weatherboard mill (NHER 7825) was located on The Street. It is now totally destroyed, but the associated Georgian miller's house remains (TG 1031 1167)
 - A post-medieval timber framed building (NHER 12610) stands at 39–41 The Street, Honingham (TG 1009 1179). It was originally constructed in the 17th century, and the timber frame infilled with wattle and daub. There is a 17th century chimney stack at the centre of the house and 19th century stacks at each end. Originally a single house, it has been divided into three properties.
- 6.15.8 At the junction of The Street and Dereham Road at TG 10289 11817, there is a postmedieval wayside hand pump (NHER 49140), built to commemorate the coronation of King Edward VII in 1902.
- 6.15.9 The former village school, and now The Pupil Referral Unit (NHER 55155), is on Mattishall Road (TG 0959 1121). The earliest parts were built in 19840, and the school extended in 1859.
- 6.15.10 To the south of the village, a postmill (NHER 15271) was built at TG 099 113 in Honingham in 1788. It has since been demolished. Two hundred metres to the east, a windmill (NHER 7826) was built at TG 1016 1139 in the early 19th century, and used until the 1890s. It was converted into a house in the 1980s. The mill workings have removed and sold. Metal detecting in the field immediately to the east (NHER 28147) and south (NHER 7818) recovered post-medieval pottery and metalwork (including a strap fitting, key harness, buckle, copper alloy rumbler bell, and a spur fragment).
- 6.15.11 Further to the south, Greenacres Farm (formerly Brick Kiln Farm) (NHER 42009) at TG 10288 10838 on Colton Road is a late 17th or early 18th century house with 19th century south wing. It is partly timber framed and partly built of brick and flint.
- 6.15.12 There are a number of 19th century milestones on the former turnpike road from Norwich to Dereham.
 - NHER 56391 at TG 1143 1116 marking Norwich 7 miles and Dereham 9 miles
 - NHER 56392 at TG 1007 1183 marking Norwich 8 miles and Dereham 8 miles
 - NHER 56404 at TG 0988 1121 marking Norwich 8 miles and Mattishall 3 miles.
- 6.15.13 Although not recorded in the NHER, Bryant's map of 1826 and subsequent OS mapping shows a brick kiln and related buildings within an area of c. 1ha at TG 0990 1093, within, or at least partly within, the Site boundary (Figs 17-21). The cartographic evidence for these brick works has been discussed above and suggests they were established in the early 19th century and were in use in some form up until the middle of the 20th century (see Section 6.3). Although no upstanding buildings remain on the site, several possible depressions are visible in the hillshade plot

derived from recent Lidar data (Fig. 2), which may equate to the earthworks shown on the various Ordnance Survey maps.

1

Easton

- 6.15.14 The West Lodge (NHER 12600) on Church Lane, Easton (TG 1346 1126) originated at a Jacobean T-shaped house with five bays (subsequently reduced to three). It was later used as a lodge for Costessy Hall to the east. It is built in brick on a T-shaped plan, with brick barns to the west and barrel-vaulted brick cellar.
- 6.15.15 Post-medieval pottery sherds (NHER 25702, NHER 52526) were found in two fields to the east of the Lodge.
- 6.15.16 To the north, Bellevue (NHER 19258) on Ringstead Lane, Easton (TG 1336 1160) dates from the 16th century. It originated as an open hall built on a flint-and-brick plinth. It has a thatched roof and a two-storey service entrance. The floor and gables were inserted in the 17th century.
- 6.15.17 Immediately to the east at TG 1322 1162, Hill Farm House (NHER 19257) was constructed in the 17th century, although was rebuilt in the 19th century. The building consists of three bays, with two storeys and a central chimney stack.
- 6.15.18 Earthworks (NHER 53655) around Hill Farm are consistent with features marked on the tithe map and First Edition Ordnance Survey map. They include a hollow way from the house south to the ford on the River Tud, as well as a sand pit.
- 6.15.19 To the south east of the West Lodge, excavations at the Longdell Hills gravel quarry at TG 14 11 between 2002 and 2008 uncovered a number post-medieval features (NHER 36414). These included ditches, and along with post-medieval pottery and tile, a copper alloy token, and coin weight.
- 6.15.20 A watching brief during construction of the Norwich Southern Bypass immediately south of the quarry recorded post-medieval ditches at TG 138 110 (NHER 25703).
- 6.15.21 Within the core of the village, three post-medieval buildings are listed in the NHER
 - The Dog Inn, Easton (NHER 12837) mostly dates to the 18th and 19th century, although parts may date back to the 17th century. There is also a 19th century flint-built outbuilding (TG 1352 1095)
 - The Methodist chapel (NHER 42683) at dates from the late 18th century and is built of flint and brick (TG 13514 10852)
 - The Old School (NHER 57044) dates to 1857 and is built of brick. The school was closed in 1953/4 and has been converted into a private dwelling. (TG 1353 1083)
- 6.15.22 There is a 19th century milestone (NHER 56390) beside St Peter's Church at TG 1300 1093, marking Norwich six miles and Dereham 10 miles.
- 6.15.23 Earthworks of a probable post medieval woodland boundary are visible in aerial photographs in Four Acre Wood, south east of the village at TG 1306 1055.



6.15.24 Fieldwalking in the south of the paraish at TG 130 097 (NHER 14270) recovered medieval/post-medieval brick, tile, and pottery dating to the 18th/19th century, along with undated slag and an unidentified iron object. This may mark the site of an otherwise unrecorded post-medieval building.

East Tuddenham

- 6.15.25 The Old Hall (NHER 13158) at East Tuddenham (TG 0883 1109) was originally constructed in the 16th and 17th centuries. It comprises a brick-built building, with a gabled porch and stepped attic gables. The associated timber-framed barn dates to the 17th century. Possibly associated with the Old Hall, East Tuddenham, was a dovecote (NHER 16566) which was either medieval or-post-medieval in date.
- 6.15.26 Berry Hall (NHER 46544) is a former vicarage on Berry Lane at TG 0955 1195. It was constructed in the early 19th century, with alterations in 1949. Associated with the vicarage is an icehouse (NHER 7308) in the Warren Plantation on Berry Lane at TG 0961 1155. It was constructed around 1850. It has a tunnel leading to a spherical chamber.
- 6.15.27 Metal detecting in East Tuddenham parish recovered two post-medieval objects within the Study Area:

| NHER No | Description | Location |
|---------|--|----------|
| 25675 | blade of iron knife with cast copper alloy handle in form of pair of | TG 09 10 |
| | lovers (probably Dutch, last quarter of the 17th century) | |
| 58435 | hooked strap fitting (probably from a sword belt), lead weight | TG 09 12 |

Colton

- 6.15.28 The former Colton School (NHER 57009) was built in 1855, south of the Church at TG 1058 0923. It was constructed in a Tudoresque style from red and yellow brick with a slate roof and some ornamentation. It is now a private home.
- 6.15.29 All four other post-medieval building in Colton village are listed in the NHER
 - The Old Hall, The Street, Colton (NHER 44520) originated as a farmhouse, first built in 1664. It was constructed in brick with 5 bays. It has 18th and 20th century extensions (TG 11048 09565)
 - The Old Horse and Groom, The Street, Colton (NHER 44521) was a former public house, dating to 1660. It is now a private dwelling. (TG 10884 09777)
 - The Malthouse (NHER 44519) originated as an 18th century farmhouse (TG 11007 09741)
 - The Barn at The Old Hall, The Street, Colton (NHER 44518) was built in brick in 1666 with a pan-tiled roof (TG 11033 09532).
- 6.15.30 Metal detecting (NHER 29711) in the field east of the Church at TG 10 09 recovered an early post-medieval silver coin, copper alloy strap fitting and furniture fitting.



Marlingford

- 6.15.31 Marlingford Hall (NHER 9247) lies immediately south of the Church at TG 1271 0813. The current hall was built in 1868, on a site which has been occupied since the 17th century.
- 6.15.32 The Old Rectory (NHER 21230) on Mill Road, Marlingford (TG 1296 0866) dates the 17th century. The original part of the building is built of flint with brick dressing. Sometime around 1800 the house was extended in brick with a slate roof.
- 6.15.33 Square (NHER 13770) on Barford Road, Marlingford (TG 1304 0916) was originally a timber-framed farmhouse. It has since been divided into separate houses. The east wing dates to the 16th century; the south wing was built in the 17th century; and the upper floor in the east wing was inserted in the 18th century. Finds on the adjoining property (TG 1306 0916) include Nottingham stoneware sherds (NHER 24156).
- 6.15.34 The Old School House (NHER 57243) on Mill Road, Marlingford (TG 1295 0889) was built in 1871 as a two-roomed national school. It has been much altered with modern extension and is now a private dwelling.
- 6.15.35 A watermill (NHER 9276) on the River Yare at Marlingford (TG 1287 0834) was originally constructed in the 18th century. The current building of three/flour stories and attics is built partly of timber and partly weatherboard. It was originally used to grind corn, but converted for hydroelectric power generation. The building is now used as workshops.
- 6.15.36 The Eastwood windmill (NHER 15948) was located at TG 1209 0912 near the eastern boundary of the Site. Its date of construction is unknown, but it is depicted in Bryant's 1826 map of Norfolk. The mill was last used in 1883. It has since been demolished.

Barford

- 6.15.37 The Barford School (NHER 56679) was constructed from brick in 1877, at TG 1140 0768. It originally consisted of a single school room, which was extended in 1897, with an additional classroom. There have been numerous modifications since. The building is still used as a school.
- 6.15.38 Four post-medieval dwellings are listed in Barford parish:
 - Hillside Cottage, Church Lane, Barford (NHER 45504). One original wall could be 16th or 17th century. The building was probably originally a single cell, with two storeys, but was mostly rebuilt and expanded in the 1950s (TG 10881 07838)
 - Dalstrand, Chapel Street, Barford (NHER 40333) is a 17th century semi-detached cottage, built of brick over a timber frame (TG 11642 07792)
 - Swallow Cottage, Chapel Street, Barford (NHER 40332) is an 18th century semidetached brick cottage, with a 19th century extension (TG 1165 0780)



 School Farm, Chapel Street, Barford (NHER 37016) is a brick farmhouse on Chapel Road at built in 1694, although much altered in the 19th century (TG 0986 1117).

| 6.15.39 | Finds from | fieldwalking an | d metal | detecting i | n the pa | rish consist | of the following: |
|---------|----------------|------------------|---------|-------------|-----------|--------------|-------------------|
| 0.15.55 | 1 11/03 11 011 | i neiawaiking ai | ametar | acteeting | in the pu | | or the ronowing. |

| NHRER No. | Description | Location |
|-----------|---|--------------|
| 25205 | A postmedieval coin dated to 1572 | TG 10 07 |
| 25217 | Two Elizabeth I pennies and an Elizabeth half groat | TG 10 07 |
| 29766 | silver coin (Elizabeth I groat) | TG 10 08 |
| 9271 | A Charles II sixpence (1660–1685) | TG 1145 0774 |
| 29415 | Silver coin and copper alloy coin weight | TG 10 08 |
| 29819 | Post-medieval sherds (stoneware pot) | TG 1152 0806 |
| 32928 | Post-medieval pottery fragments | TG 1117 0784 |

6.16 20th Century

- 6.16.1 Most of the 20th century features listed in the NHER relate to World War Two, with one record relating to the Cold War. None of these structures lie within the Site itself.20th century sites listed in the NHER are shown in Fig. 13.
- 6.16.2 There are WWII structures at Honingham Hall (NHER 7821).
- 6.16.3 A possible WWII searchlight battery (NHER 53491) is located west of Barford at TG 1054 0771. It is visible as earthworks, cropmarks and soilmarks. The site may also represent bomb craters or gun emplacements.
- 6.16.4 Aerial photographs show a second more-probable WWII searchlight battery (NHER 34084) at TG 1185 1178, east of Honingham, along with a defensive gun emplacement, pillbox and other accommodation buildings. Further to the east, at TG 1241 1209, aerial photographs show probable weapons pits south of Brick Kiln Clump. Another site, visible in aerial photographs, with two possible weapons pits (NHER 53656) is north of Easton at TG 1353 1115.
- 6.16.5 There are two possible bomb craters (NHER 53541) at TG 0999 0967.
- 6.16.6 A Royal Observer Corps post (NHER 13157) was set up on Barnham Broom Road, south of Honingham at TG0923 1019. It operated from 1962 to 1991. The post provided accommodation to observers watching for enemy planes.

6.17 Undated cropmarks and earthworks

6.17.1 Aerial photographs were reviewed by the National Mapping Programme (NMP) in 2010. Virtually all of the features identified are either cropmarks, with a much smaller number of earthworks also identified in a few locations. The nature of aerial photographic assessment means features cannot be dated directly, although a few have been assigned to broad periods based on their morphology.



6.17.2 Earthworks and cropmarks mapped by the NMP are shown in Fig. 14.

North-eastern part of the Site

- 6.17.3 The most extensive area of cropmarks lies in the north-eastern quarter of the Site. It includes the Bronze Age ring barrows (NHER 12809) north of Grange Lane, with at least four barrows identified. There are another one or two possible ring dicthes 700m to the northeast (NHER 53679). In the same area, there are extensive areas of ditches and trackways (NHER 53628, 53682, 53683). As many are either aligned or perpendicular to one another, these would be best explained as remnants of ditched field systems and trackways between them. Two trench-based evaluations north of Grange Lane (ENF141317 and ENF140392) suggested an Iron Age date for these features, although very few finds were recovered in either evaluation. This field system may extend eastwards, outside the Site boundaries: undated cropmarks to the east (NHER 53662) share a broadly similar alignment.
- 6.17.4 Two hundred metres south west of the four barrows discussed above is a rectangular enclosure, measuring 80 metres north to south, and at least 60m east to west. It either joins or is bisected by a post-medieval field boundary to the east. Pottery found in fieldwalking at this location (NHER 54365; see above) is all medieval and post-medieval, although the feature does not correspond to any feature on historic maps.

North-western corner of Site

6.17.5 There are cropmarks of a trackway (NHER 53624) in the most north-easterly field within the Site, south of Honingham. It is angled with respect to the field boundaries recorded on early maps.

Southern part of the Site

- 6.17.6 There are banks and cropmarks within Colton Wood (NHER 53501), forming small rectilinear enclosures, and a possible trackway. They are presumably enclosures related to management of the woodland. Although Colton Wood is recorded as replanted Ancient Woodland (pre AD 1600) in the Ancient Woodland Inventory (Natural England) it is notable that Faden's 1797 map (Fig. 16) does not show the wood, whilst Bryant's 1826 map (Fig. 17) shows what does appear to be Colton wood, but labelled as a plantation strongly suggesting that this wood and its associated features date instead to the early 18th century.
- 6.17.7 Immediately to the north, just outside the Site's eastern boundaries, is the cropmark of a small trapezoidal enclosure (NHER 53540), measuring roughly 50 by 40 metres. This is only visible in a single photograph, and so may only be a temporary agricultural mark.



Outside the Site: north of Honingham Church

6.17.8 Along the banks of the River Tud, north of Honingham's church, are earthworks and cropmarks. To the northeast (NHER 28552), earthworks create a series of rectangular platforms, relating to medieval tofts along the River. To the northwest (NHER 53627), there is a cropmark of a 'playing card' shaped enclosure, roughly 70 x 50m in size, with a parallel ditch on the northwest side. There also appears to be a trackway to and other ditches on the eastern side. This is interpreted as a temporary Roman army camp, although a domestic enclosure is also possible. There is the corner of another round-cornered enclosure 200m to the northwest.

Outside the Site: west of Colton

6.17.9 There is a large sub-square enclosure (NHER 53623) west of Colton, along with surrounding cropmarks. Based on its morphology, it is likely to be late prehistoric or Roman in date. There are also fragmentary ditches apparent as cropmarks immediately to the west, presumably remnants of a field system. As they are on a different alignment to the enclosure, they presumably belong to a different phase of (?prehistoric) activity.

Outside the Site: Southwest around Marlingford

- 6.17.10 There is an area of complex cropmarks between Marlingford Hall and the village of Marlingford (NHER 13357, 36400, 53521, 53522, 53523), roughly a kilometre outside the Site's boundaries. Their complexity suggests at several phases of activity. The very earliest, an elongated enclosure, is interpreted as a Neolithic long barrow NHER 13357). A sub-triangular enclosure defined by a substantial ditch (NHER 36400) is overlain by less substantial ditches forming trackways and linear division. This is interpreted to indicate the small enclosure may date to either the Bronze Age or Iron Age. The overlying ditches (NHER 53521) are interpreted as Iron Age or Roman. Two hundred metres to the east are two rectilinear enclosures (NHER 53522, 53523), both 50m wide and the larger 100m long. All of these cropmarks lie on the lower ground around the River Yare, but it is possible that associated field systems may extend westwards a kiloemtre, where they would cross into the Site.
- 6.17.11 On the eastern bank of the River Yare at Marlingford, there are also earthworks and cropmarks (NHER 23878). It is interpreted as a double or compartmented moat, defined by a substantial rectangular ditch. It may also, however, be a fishpond or decoy pond associated with Marlingford Hall (NHER 9247).

7 PREVIOUS IMPACTS AND SURVIVAL

7.1.1 Virtually the entire Site has been used for arable farming for the entire historic period, with the exception of the water meadows and ancient woodland in the southern part of the Site, and two small areas of 18th to 20th century woodland.



Although the site abuts Greenacres Farm, there are no houses or other buildings within the Site boundaries.

1

- 7.1.2 Buried archaeology within the Site is therefore only likely to have been affected by ploughing. The effects of ploughing are apparent: there is no upstanding ridge-and furrow anywhere within the 2000 ha. of the study area and very few upstanding earthworks. Notably, none of the 4–6 identified Bronze Age barrows within the Site are upstanding, having all be ploughed flat.
- 7.1.3 Only two fields within the Site provide data on topsoil depth: the two evaluations immediately north of Grange Lane (ENF141317 and ENF140392; Fig. 15). They report combined topsoil and subsoil depths of 0.4 0.5m on the highest points of the clay plateau, increasing to 0.6–0.7m on the slopes, with some areas of colluvium increasing depths to over 1.0m. This is broadly consistent with BGS boreholes along the A47, north of the site, where topsoil depths were 0.3–0.5m, sometimes with up to 0.65m of underlying colluvium.
- 7.1.4 On the basis of this admittedly limited information, it appears that archaeological preservation on gently sloped areas (slope ratio 1:8 to 1:4) is therefore likely to be good, particularly where colluvium has blanketed older archaeological layers, but only larger features are likely to have survived plough truncation on the level plateau (slopes less than 1:8). Areas in more steeply sloped area (greater than 1:4) may have to have suffered some soil erosion, which may have removed buried archaeology, unless erosion deposited protective colluvium.

8 ARCHAEOLOGICAL POTENTIAL (FIGS 29-34)

8.1.1 The section provides a brief assessment of the archaeological potential of the site, in terms of the likelihood of significant archaeological remains being encountered within different areas of the Site. This assessment has been arranged by broad period, and the potential of different parts of the Site are typically attributed an indicative value of **low**, **moderate** and **high** potential. For each period a map of archaeological potential has been prepared (Figs 29-34). It is emphasised that these maps are *highly* generalized and should not be taken to represent an accurate or precise plotting of the archaeological resource over the Site. In particular, although large areas of the Site are mapped as having low potential for many of the periods discussed here, this is based on a qualitative assessment - drawing on the existing archaeological and historical record and broader understandings of the character of the landscape history in the region - and does not preclude the potential for significant, unanticipated, archaeological remains to be present in these areas.

Palaeolithic, Mesolithic, Neolithic

8.1.2 Archaeological potential for earlier prehistoric remains is essentially limited to the areas flanking the rivers in the northern and southern parts of the Study Area. Thus archaeological traces of activity of this date will probably be confined to the northern and southern margins of the site. In these areas, there is a **moderate** chance of

recovering work flints from the topsoil, with a **low** chance of recovering pits, *in situ* flint scatters, or burnt mounds in specific locations. Over the remainder of the Site there is a **low** potential for any earlier prehistoric remains. See Fig. 29.

Bronze Age and Early Iron Age

8.1.3 Bronze Age archaeology appears limited to the river corridors and areas of sand and gravel Sheringham Cliffs Formation geology away from the rivers. Within these areas, there is a **high** potential of Bronze Age archaeology around the known barrows (NHER 12809, 12808, 53679), and with **moderate** potential for stray metal finds along the River Yare, and **moderate** potential for buried archaeology elsewhere on the Sheringham Cliffs Formation geology. Elsewhere on the Site covered by Lowestoft Formation diamicton, there is **low** potential for Bronze Age archaeology. See Figure 30.

Later Iron Age and Roman

- 8.1.4 Settlement activity is likely to be concentrated around the river corridors (moderate potential), but field systems may extend over much of clay plateau in the Later Iron Age and Roman periods. Within the Site, therefore, the there is a **low** to **moderate** probability of low-level field boundaries over much of the site.
- 8.1.5 Based on the findings of the two evaluations north of Grange Lane (ENF140392 and ENF141317), there is a **high** potential for further Roman cremations (and possibly inhumations) around the Bronze Age barrows in this area.
- 8.1.6 There is a **moderate** possibility that the otherwise undated (possibly Roman) road (NHER 9275) in the east of the Study area may cross the Site, east west, heading to Colton.
- 8.1.7 These areas are shown in Figure 31.

Anglo-Saxon

8.1.8 Anglo-Saxon activity within the Site is likely to be concentrated around Honingham church, Easton Church and Colton. There is a **moderate** potential for Middle and Later Saxon activity around these two areas, and a **low** potential along the south of the site, opposite Barford. Over the rest of the Site, there is a **low** to **moderate** chance of Middle and Late Saxon field systems, represented by boundary ditches. See Figure 32.

Medieval

8.1.9 As with the Anglo-Saxon period, medieval settlement activity within the site is likely to be concentrated around Honingham church, Easton church and Colton – settlement at Barford and Marlingford is too far from the boundaries to extend into the Site. There is high potential for surviving archaeology around both churches. The rest of the Site is likely to have been used for arable cultivation, and so there is a



moderate potential for finding former field boundaries and low potential for remains of ridge and furrow. See Figure 33.

1

Post-medieval and modern

8.1.10 All of the site will have been used for arable cultivation for the post-medieval and modern periods. There is a **high** potential for recovering agricultural activity close to settlement and established farms (notably Greenacres Farm, Honingham) and in the fields immediately south of modern Honingham. Within this general area there is a very **high** probability that remains relating to the 19th to 20th century brick kiln/works survive in the area around TG 0990 1093, west of Greenacres Farm, and these may include the foundations of buildings and subsurface remains of one or more brick kilns. There is also a high potential to encounter ditches and upstanding earthworks (banks) in the area of Colton Wood associated with the management of the woodland here – probably dating to the 19th century (see Section 6.17). Elsewhere, remains of post-medieval/early modern field boundaries and marling pits/ponds removed over the course of the 20th century will be found over much of the site, but they have low archaeological significance and Fig. 34 therefore shows much of the site as having low potential.

9 FUTURE WORK

9.1.1 The need for any further archaeological work within the Site, and the most appropriate methods, will be determined by the Norfolk Historic Environment Service. Here, we summarise the usefulness that various archaeological prospection techniques are likely to contribute to assessment archaeological potential of the site.

Aerial photographs

9.1.2 The Site has already been reviewed as part of the National Mapping Programme in 2010. While more aerial photographs have become available since, they are unlikely to add substantially to the findings already recorded.

Fieldwalking and metal detecting

9.1.3 Fieldwalking has been actively undertaken in the wider study area, particularly in Barford parish and north of the River Tud. Metal detecting has also taken place widely over the Study Area. The density of finds recorded to date in the Site is low however, and additional fieldwalking and metal detecting is unlikely to recover more than occasional stray finds. Consequently, fieldwalking and metal detecting are unlikely to contribute significantly as prospection tools.

Geophysical survey

9.1.4 There are three cases where evaluation trenches have followed geophysical survey, allowing the survey results to be assessed. Generally, results have been poor:



- the geophysical survey on sandy soil north of Grange Lane (ENF131317) failed to detect the two field systems identified in trenching
- the geophysical survey on the group of ring ditches north of Grange Lane (ENF139751) identified the barrow ditch and larger field boundaries (c. 1-1.2m wide), but not the numerous smaller ditches, which are presumably related to the field system found in the adjoining field.
- The evaluation at St Peter's Church (ENF141431) reported that features excavated corresponded poorly to geophysical results.
- 9.1.5 In all three cases, all geophysical surveys have taken place on or close to soils underlain by sands and gravels of the Sheringham Cliffs formation, and this may be affecting their sensitivity to all but the largest features. Geophysical survey may produce better results elsewhere on the soil, where the superficial geology comprises diamicton of the Lowestoft Formation.

Trenched evaluation

9.1.6 Trenched evaluation is likely to be the most informative evaluation technique in those parts of the site where there are no cropmarks recorded by the NMP. On parts of the Site where the superficial geology consists of sands and gravels, it is likely to be the only reliable technique for identifying the extent and nature of buried archaeology. As noted in Section 7, archaeological preservation is likely to be best on sloped land, rather than the flat plateau.

10 CONCLUSION

- 10.1.1 The desk-based assessment presented in this report suggests that large parts of the Site are of relatively low archaeological potential. This applies especially to the much of the central and southern parts of the site, which are located on heavy clay soils away from the river valleys and at a remove from current and historic settlements. Archaeological remains across much of this area are likely to be scarce and of relatively recent date, probably largely relating to former field boundaries.
- 10.1.2 Restricted areas with greater archaeological potential have, however, been identified, largely in certain areas of the northern part of the site. These areas of moderate to high archaeological potential include:
 - the Bronze Age ring ditches (round barrows) and later Roman burials north of Grange Lane, as well as a further ring ditch identified in cropmarks 700m to the north east
 - Iron Age and Roman field systems in the northern part of the site, where they have been mapped by the NMP
 - Potential medieval settlement activity immediately south of St Andrew's Church, Honingham, and possibly west of St Peter's Church, Easton
- 10.1.3 Given that the available aerial photographs covering the site have seen exhaustive analysis as part of the NMP, and that the results of geophysical survey on the Site



have generally been poor, it is suggested that any further assessment of the archaeological potential of specific areas within the Site would be best served by programmes of archaeological trial trenching.



APPENDIX A GAZETTEER OF KNOWN ARCHAEOLOGY WITHIN THE STUDY AREA

Summary of entries from the Norfolk Historic Environment Record (NHER) within the Search Area, one kiloemtre around the Site boundaries.

| NHER No. | Location | Name | Monument Type | Periods |
|----------|---------------|---|------------------------------------|--------------------------------------|
| 7302 | TG 0960 1170 | Neolithic axehead | Findspot | Neolithic |
| 7308 | TG 0961 1155 | Post medieval icehouse | Icehouse | Post-medieval |
| 7809 | TG 129 110 | Neolithic axehead | Findspot | Neolithic |
| 7814 | Not displayed | 4th century AD Roman coin hoard | Findspot | Roman |
| 7815 | TG 1020 1163 | Neolithic polished axehead from the River Tud at Honingham | Findspot | Neolithic |
| 7818 | Not displayed | Honingham Iron Age coin hoard | Findspot | Iron Age, Medieval, Post-medieval |
| 7819 | TG 1335 1124 | The Cross | Cross | Medieval |
| 7821 | TG 1122 1235 | Site of Honingham Hall | Great House, Linear Feature, Yard, | Post-medieval, |
| | | | Garden Feature | 20th century |
| 7823 | TG 1141 1124 | St Andrew's Church, Honingham | Church, Church | Medieval |
| 7824 | TG 1117 1182 | Post medieval hydraulic ram | Hydraulic Ram | Post-medieval |
| 7825 | TG 1031 1167 | Site of a post medieval watermill and a surviving post medieval mill house | House, Watermill | Post-medieval |
| 7826 | TG 1016 1139 | 19th century windmill | Windmill | Post-medieval |
| 7827 | TG 1300 1097 | St Peter's Church, Easton | Church, Church | Medieval |
| 8870 | TG 0959 0868 | Human skull and undated finds | Findspot | |
| 8872 | TG 098 098 | Neolithic axehead from west of Manor Farm | Findspot | Neolithic |
| 9238 | TG 1029 0943 | Neolithic blade | Findspot | Neolithic |
| 9244 | TG 1281 0956 | Roman pot northwest of Old Hall | Findspot | Roman |
| 9245 | TG 126 083 | Medieval moated site of Old Hall | Moat | Medieval |
| 9247 | TG 1271 0813 | Marlingford Hall | Great House | Post-medieval |
| 9248 | TG 1289 0949 | Undated pestle from northwest of Old Hall | Findspot | |
| 9249 | TG 1152 0786 | Flint implement | Findspot | Neolithic |
| | | | | |



| NHER No. | Location | Name | Monument Type | Periods |
|----------|--------------|--|--|-----------------|
| 9271 | TG 1145 0774 | Post medieval coin | Findspot | Post-medieval |
| 9273 | TG 128 096 | Site of possible archaeological features | Site | |
| 9275 | TG 131 098 | Undated road | Road | Roman |
| 9276 | TG 1287 0834 | Marlingford Mill | Power Station, Watermill | Post-medieval |
| 9280 | TG 1044 0932 | St Andrew's Church, Colton | Church | Roman, Medieval |
| 9281 | TG 1271 0832 | St Mary's Church, Marlingford | Church, Church | Medieval |
| 9282 | TG 1069 0799 | St Botolph's Church, Barford | Church, Church | Medieval |
| 12600 | TG 1346 1126 | West Lodge | Barn, House, Lodge, Cellar | Post-medieval |
| 12610 | TG 1009 1179 | 39 to 41 The Street | House, House, Timber Framed | Post-medieval |
| | | | Building, Timber Framed Building | |
| 12611 | TG 1085 1209 | 19th century game larder or oast house | Oasthouse?, Game Larder | Post-medieval |
| 12794 | TG 1046 1170 | Site of Village Farm | House, Timber Framed Building | Post-medieval |
| 12808 | TG 1212 1094 | Prehistoric flint flake | | Bronze Age |
| 12809 | TG 1158 1061 | Possible Bronze Age ring ditches | Ring Ditch, Round Barrow, Barrow Cemetery | Bronze Age |
| 12837 | TG 1352 1095 | The Dog | Inn | Post-medieval |
| 13157 | TG 0923 1019 | Royal Observer Corps post | Royal Observer Corps Site, Orlit Post | 20th century |
| 13158 | TG 0883 1109 | The Old Hall | Barn, Timber Framed Building, House | Post-medieval |
| 13357 | TG 1271 0846 | Cropmark of probable Neolithic long barrow or elongated enclosure | Oval Enclosure, Long Barrow, Enclosure, Oval Enclosure, Subrectangular Enclosure, Subrectangular Enclosure, Mortuary Enclosure | Neolithic |
| 13770 | TG 1304 0916 | The Square | Hall House, House | Post-medieval |
| 13976 | TG 128 084 | Neolithic to Bronze Age worked flints | Findspot | Neolithic |
| 14270 | TG 130 097 | Possible post-medieval building, prehistoric, medieval and post-medieval finds | Building, Findspot | Post-medieval |
| 15271 | TG 099 113 | Site of a post medieval windmill | Windmill | Post-medieval |

©Oxford Archaeology Ltd



| NHER No. | Location | Name | Monument Type | Periods |
|----------|--------------|--|-------------------------------|---|
| 15898 | TG 1262 1069 | Neolithic axehead and Roman pottery | Findspot | Neolithic, Roman |
| 15948 | TG 1209 0912 | Site of Eastwood tower mill | Tower Mill | Post-medieval |
| 16099 | TG 10 11 | Roman coin | Findspot | Roman |
| 16308 | TG 1330 1104 | Undated pit, Neolithic to Bronze Age scraper, flakes and Roman coin | Pit, Findspot | Neolithic, Roman |
| 16389 | TG 1194 1176 | Mesolithic/Early Neolithic worked flints and ?Early Saxon and medieval pottery sherds | Findspot | Mesolithic, Anglo-Saxon, Medieval |
| 16390 | TG 1216 1211 | Probable Early Neolithic flint-working site and multi- period finds | Findspot, Lithic Working Site | Mesolithic, Iron Age, Roman, Anglo-Saxon, Medieval |
| 16566 | TG 101 113 | Site of dovecote | Dovecote, Dovecote | Post-medieval |
| 17038 | TG 1212 1073 | Multi-period finds | Findspot | Neolithic, Medieval, Post- medieval |
| 17163 | TG 1211 1183 | Multi-period finds, undated mounds and suggested World War Two firing range | Mound, Firing Range? | Neolithic, Iron Age, Anglo- Saxon, Medieval, Post- medieval |
| 17553 | TG 1277 0891 | Medieval and post medieval pot from west of Marlingford School | Findspot | Medieval, Post-medieval |
| 17926 | TG 1240 0805 | ?Palaeolithic flint flake | Findspot | Palaeolithic |
| 17928 | TG 1223 0802 | Prehistoric flint flakes and medieval pottery | Findspot | Medieval |
| 17930 | TG 1214 0812 | Burnt mound | Burnt Mound, Findspot | Bronze Age |
| 17937 | TG 1165 1179 | Multi-period finds | Findspot | Neolithic, Anglo-Saxon, Medieval |
| 17938 | TG 1304 1082 | Medieval coin | Findspot | Medieval |
| 18262 | TG 12 08 | Possible medieval moat | Moat | Medieval |
| 19257 | TG 1322 1162 | Hill Farm House | House | Post-medieval |
| 19258 | TG 1336 1160 | Bellevue, Ringland Lane | Hall House, House | Post-medieval |
| 19418 | TG 1030 1112 | Prehistoric flint flakes | Findspot | Neolithic |
| 19552 | TG 1137 0767 | Medieval pottery find in Garden of The Dormers, Chapel Street | Findspot | Medieval |



| NHER No. | Location | Name | Monument Type | Periods |
|----------|--------------|---|-----------------|-------------------------------|
| 19736 | TG 130 082 | Mesolithic tranchet adze and Neolithic/Bronze Age worked flints | Findspot | Mesolithic, Neolithic |
| 19743 | TG 1240 0856 | Neolithic to Bronze Age worked flints | Findspot | Neolithic |
| 19745 | TG 128 086 | Neolithic to Bronze Age worked flints | Findspot | Neolithic |
| 19755 | TG 125 104 | Neolithic to Bronze Age worked flints | Findspot | Neolithic |
| 19969 | TG 135 099 | Neolithic to Bronze Age worked flints | Findspot | Neolithic |
| 19986 | TG 125 084 | Neolithic to Bronze Age worked flints | Findspot | Neolithic |
| 19987 | TG 1251 0806 | Neolithic to Bronze Age worked flints from field west of Marlingford Hall | Findspot | Neolithic |
| 20008 | TG 11 10 | Multi-period finds | Findspot | Neolithic, Bronze Age, |
| | | | | Anglo-Saxon, Medieval |
| 20009 | TG 120 107 | Neolithic and Bronze Age flint artefacts | Findspot | Neolithic |
| 20010 | TG 122 104 | Neolithic/Bronze Age flint artefacts and medieval pottery | Findspot | Neolithic, Medieval |
| 20011 | TG 1238 1045 | Neolithic to Bronze Age flakes and blades | Findspot | Neolithic |
| 20015 | TG 133 100 | Neolithic to Bronze Age worked flints | Findspot | Neolithic |
| 20662 | TG 1232 0904 | Prehistoric worked flints | Findspot | Neolithic |
| 20663 | TG 1223 0881 | Prehistoric worked flints | Findspot | Neolithic |
| 20664 | TG 1248 0868 | Prehistoric worked flints | Findspot | Neolithic |
| 20858 | TG 10 09 | 10th century strap end | Findspot | Medieval |
| 21230 | TG 1296 0866 | Old Rectory | House, Vicarage | Post-medieval |
| 23425 | TG 1182 1203 | Prehistoric, Neolithic, Roman and medieval material | Findspot | Neolithic, Roman, Medieval |
| 23427 | TG 1260 1196 | Neolithic flint artefacts and medieval pottery | Findspot | Neolithic, Medieval |
| 23429 | TG 121 117 | Multi-period worked flints and pottery sherds | Findspot | Mesolithic, Neolithic, |
| | | | - | Medieval, Post-medieva |
| 23859 | TG 1245 0914 | Palaeolithic and Neolithic worked flints and Late | Findspot | Palaeolithic, Neolithic, |
| | | Saxon pottery | | Anglo-Saxon |



| NHER No. | Location | Name | Monument Type | Periods |
|----------|--------------|--|------------------------------------|-------------------------|
| 23878 | TG 1295 0814 | Possible medieval moat, or fishpond or decoy pond | Fishpond?, Moat, Fishpond?, | Medieval |
| | | of medieval to post medieval date | Rectilinear Enclosure, Rectilinear | |
| | | | Enclosure, Decoy Pond? | |
| 24156 | TG 1306 0916 | Medieval and post medieval pot from garden of | Findspot | Medieval, Post-medieval |
| | | White Cottage, Barford Road | | |
| 24220 | TG 10 08 | Multi-period metal and pottery finds | Findspot | Roman, Anglo-Saxon, |
| | | | | Medieval |
| 25204 | TG 0972 0773 | Flint and pottery finds | Findspot | Neolithic, Medieval |
| 25205 | TG 10 07 | Multi-period finds | Findspot | Neolithic, Anglo-Saxon, |
| | | | | Medieval, Post-medieval |
| 25213 | TG 1008 0849 | Medieval pottery fragments | Findspot | Medieval |
| 25214 | TG 1027 0846 | Medieval pottery fragments | Findspot | Medieval |
| 25215 | TG 104 083 | Neolithic flint flakes and blades | Findspot | Neolithic |
| 25216 | TG 1049 0835 | Prehistoric flint flake | Findspot | Neolithic |
| 25217 | TG 10 07 | Neolithic flint flake and assorted pottery and metal | Findspot | Neolithic, Anglo-Saxon, |
| | | finds | | Post-medieval |
| 25218 | TG 1003 0803 | Roman and medieval pottery finds | Findspot | Roman, Medieval |
| 25219 | TG 101 076 | Medieval pottery | Findspot | Medieval |
| 25220 | TG 103 076 | Prehistoric flint flakes | Findspot | Neolithic |
| 25221 | TG 1040 0772 | Medieval pottery sherd | Findspot | Medieval |
| 25222 | TG 1080 0765 | Late Saxon pottery | Findspot | Anglo-Saxon |
| 25230 | TG 1089 0789 | Late Saxon and medieval pottery sherds in Saw Pit | Findspot | Anglo-Saxon, Medieval |
| | | Field | | |
| 25231 | TG 1098 0785 | Multi-period pottery finds | Findspot | Roman, Anglo-Saxon, |
| | | | | Medieval |
| 25232 | TG 1095 0781 | Late Saxon and medieval pottery sherds | Findspot | Anglo-Saxon, Medieval |
| 25233 | TG 1106 0781 | Medieval pottery finds | Findspot | Medieval |
| 25234 | TG 11 08 | Prehistoric, medieval and medieval/post-medieval | Findspot | Neolithic, Medieval |
| | | finds | | |
| 25235 | TG 1159 0838 | Medieval pottery finds | Findspot | |



| | pe new settlement | | ± | |
|----------|-------------------|--|------------------------------|--------------------------|
| NHER No. | Location | Name | Monument Type | Periods |
| 25236 | TG 1172 0831 | Neolithic worked flint, Roman object, and medieval | Findspot | Neolithic, Roman, |
| | | to post medieval finds | | Medieval |
| 25237 | TG 119 078 | Roman pottery finds | Findspot | Roman |
| 25238 | TG 1208 0791 | Prehistoric flint scraper | Findspot | Neolithic |
| 25675 | TG 09 10 | Post medieval knife | Findspot | Post-medieval |
| 25701 | TG 12 11 | Late medieval vessel foot | Findspot | Medieval |
| 25702 | TG 131 112 | Multi-period finds | Findspot | Neolithic, Roman, |
| | | | | Medieval, Post-medieval |
| 25703 | TG 138 110 | Possible Bronze Age pits and post medieval ditches | Pit, Pit, Ditch, Findspot | Bronze Age, Post-medieva |
| 25767 | TG 08 11 | Roman coins and metalwork | Findspot | Roman, Anglo-Saxon, |
| | | | | Medieval |
| 25966 | TG 10 09 | Roman buckle and brooch plate | Findspot | Roman |
| 28147 | TG 10 11 | Multi-period metalwork | Findspot | Medieval, Post-medieval |
| 28282 | TG 10 09 | Medieval coin | Findspot | Medieval |
| 28552 | TG 1197 1132 | Possible medieval toft | Moat, Toft, Enclosure, House | Medieval |
| | | | Platform, Building Platform, | |
| | | | Rectangular Enclosure | |
| 28684 | TG 11 11 | Roman and medieval to post-medieval finds | Findspot | Roman, Medieval, Post- |
| | | | | medieval |
| 28858 | TG 10 09 | Medieval coin | Findspot | Roman, Medieval |
| 28859 | TG 10 09 | Roman coin | Findspot | Roman |
| 29040 | TG 1276 1100 | Prehistoric flint flake | Findspot | Neolithic |
| 29041 | TG 1280 1100 | Prehistoric flint flake | Findspot | Neolithic |
| 29042 | TG 1290 1101 | Prehistoric flint flake | Findspot | Neolithic |
| 29043 | TG 13 11 | Roman and medieval metal finds | Findspot | Roman, Medieval |
| 29044 | TG 13 11 | Medieval sword or belt fitting | Findspot | Medieval |
| 29045 | TG 1348 1100 | Medieval coin | Findspot | Medieval |
| 29046 | TG 1366 1103 | Possible prehistoric hearth | Hearth | Iron Age |
| 29415 | TG 10 08 | Multi-period metal objects and coins | Findspot | Roman, Anglo-Saxon, |
| | | - | | Medieval, Post-medieval |

©Oxford Archaeology Ltd



| NHER No. | Location | Name | Monument Type | Periods |
|----------|---------------|--|----------------------------------|-------------------------|
| 29418 | TG 10 09 | Multi-period finds including Viking trefoil brooch | Findspot | Roman, Anglo-Saxon, |
| | | | | Medieval |
| 29708 | TG 11 11 | Middle Saxon or Late Saxon tweezers | Findspot | Anglo-Saxon |
| 29711 | TG 10 09 | Multi-period finds | Findspot | Roman, Anglo-Saxon, |
| | | | | Medieval, Post-medieval |
| 29766 | TG 10 08 | Post medieval coin | Findspot | Post-medieval |
| 29818 | TG 1031 0819 | Lava quern fragment | Findspot | Roman/Anglo- |
| | | | | Saxon/Medieval |
| 29819 | TG 1152 0806 | Roman, Middle Saxon, medieval and post-medieval | Findspot | Roman, Anglo-Saxon, |
| | | pottery sherds | | Medieval, Post-medieval |
| 30067 | TG 1106 0963 | Post medieval apple corer | Findspot | Post-medieval |
| 30408 | TG 0932 1160 | Medieval ridge and furrow | Ridge And Furrow, Site | Medieval |
| 31149 | TG 1058 0820 | Multi-period pottery finds | Findspot | Roman, Medieval |
| 31150 | TG 11 07 | Pottery and metal finds | Findspot | Roman, Medieval |
| 31987 | TG 12 08 | Bronze Age hammer | Findspot | Bronze Age |
| 32858 | TG 1398 1092 | Prehistoric finds | Findspot | Neolithic |
| 32928 | TG 1117 0784 | Multi-period flint and pottery finds | Findspot | Post-medieval |
| 33050 | TG 131 097 | Prehistoric burnt flints | Burnt Mound | Bronze Age |
| 33546 | TG 0966 0799 | Hollands Hill | Hall House, House, Timber Framed | Medieval |
| | | | Building, Barn, Timber Framed | |
| | | | Building, Timber Framed Barn | |
| 34084 | TG 1185 1178 | Probable World War Two searchlight battery | Searchlight Battery, Gun | 20th century |
| | | | Emplacement, Pillbox? | |
| 34885 | TG 13 11 | Medieval buckle plate | Findspot | Medieval |
| 35517 | TG 0997 0862 | Undated rectangular enclosure | Rectangular Enclosure | undated cropmarks |
| 35785 | TG 13 11 | 13th to 16th century copper alloy vessel | Findspot | Medieval |
| 35798 | Not displayed | Early Bronze Age axehead | Findspot | Bronze Age |
| 36098 | TG 13 11 | Late Neolithic to Early Bronze Age dagger or | Findspot | Neolithic |
| | | discoidal knife | | |
| 35994 | TG 1377 1094 | 42 Norwich Road | | |



| NHER No. | Location | Name | Monument Type | Periods |
|----------|----------------|--|--|---|
| 36242 | TG 1110 0975 | 12th century pot | Findspot | Anglo-Saxon |
| 36400 | TG 1271 0856 | Site of curvilinear enclosure of possible Bronze Age or Iron Age date | Sub Circular Enclosure, Sub Circular Enclosure, Curvilinear Enclosure, Curvilinear Enclosure, Enclosed Settlement?, Enclosed Settlement?, Stock Enclosure?, Stock Enclosure? | undated cropmarks |
| 36414 | TG 14 11 | Multi-period features at Longdell Hills gravel quarry | Pit, Ditch, Post Hole, Oven, Charcoal Production Site, Gully, Pit, Gully, Post Hole, Gully, Pit, Ditch, Ditch, Pit, Post Hole, Pit, Findspot, Enclosure?, Ditch | Neolithic, Bronze Age, Iron Age, Roman, Medieval, Post-medieval |
| 36671 | TG 1177 1102 | Prehistoric flint artefacts | Findspot | Neolithic |
| 37016 | TG 1143 0774 | School Farm | House | Post-medieval |
| 37116 | TG 0986 1117 | Neolithic polished axehead | Findspot | Neolithic |
| 37298 | TG 11759 11330 | Church Farm | Barn, Farm, Farmhouse, Cart Shed, Nissen Hut | Post-medieval |
| 39904 | TG 09 08 | Possible Bronze Age hammer | Findspot | Bronze Age |
| 40332 | TG 1165 0780 | Swallow Cottage, Chapel Street | House | Post-medieval |
| 40333 | TG 11642 07792 | Dalstrand, Chapel Street | Timber Framed House | Post-medieval |
| 40994 | TG 13156 09212 | Neolithic axehead | Findspot | Neolithic |
| 42009 | TG 10288 10838 | Greenacres Farm, Colton Road | Timber Framed House | Post-medieval |
| 42683 | TG 13514 10852 | Methodist Chapel | Methodist Chapel, Nonconformist Chapel, House | Post-medieval |
| 44183 | TG 10998 12525 | Honingham Park | Landscape Park | Post-medieval |
| 44518 | TG 11033 09532 | Barn, The Old Hall, The Street, Colton | Barn | Post-medieval |
| 44519 | TG 11007 09741 | Malthouse | Farmhouse | Post-medieval |
| 44520 | TG 11048 09565 | The Old Hall, The Street, Colton | Farmhouse | Post-medieval |
| 44521 | TG 10884 09777 | The Old Horse and Groom, The Street, Colton | Public House, Timber Framed House | Post-medieval |
| 46544 | TG 0955 1195 | Berry Hall | Vicarage, House | Post-medieval |
| 45504 | TG 10881 07838 | Hillside Cottage, Church Lane | Timber Framed House, Wall Painting, Wall Painting | Post-medieval |

©Oxford Archaeology Ltd



| NHER No. | Location | Name | Monument Type | Periods |
|---------------|----------------|---|--|---|
| 49140 | TG 10289 11817 | Post medieval wayside hand pump | Hand Pump, Wayside Pump | Post-medieval |
| 52526 | TG 13 11 | Prehistoric flakes and Pottery dating from late Saxon to post medieval period. | Findspot | Anglo-Saxon, Medieval, Post-medieval |
| 53491 | TG 1054 0771 | Site of probable World War Two searchlight battery or bomb craters | Searchlight Battery?, Bomb Crater?, Gun Emplacement? | 20th century |
| 53499 | TG 1027 0803 | Site of undated linear features of uncertain archaeological significance | Bank (Earthwork), Trackway?, Ditch, Field Boundary? | undated cropmarks |
| 53501 | TG 1147 0877 | Boundaries of unknown date within Colton Wood | Boundary Bank, Boundary Bank, Boundary Ditch, Boundary Ditch, Trackway?, Trackway?, Hollow Way?, Hollow Way? | undated cropmarks |
| 53521 | TG 1276 0852 | Site of probable enclosure complex and associated linear features of possible Iron Age to Roman date | Rectilinear Enclosure, Rectilinear Enclosure, Polygonal Enclosure, Polygonal Enclosure, Settlement?, Settlement?, Round House (Domestic)?, Ring Ditch, Ring Ditch, Pit, Pit, Well?, Well?, Boundary Ditch, Boundary Ditch, Trackway, Trackway | undated cropmarks |
| 53522 | TG 1253 0863 | Site of possible enclosures of Iron Age to Roman date | Rectilinear Enclosure?, Rectilinear Enclosure? | undated cropmarks |
| 53523 | TG 1248 0850 | Site of possible enclosure of unknown date | Trapezoidal Enclosure, Trapezoidal Enclosure, Annexe Enclosure?, Annexe Enclosure? | undated cropmarks |
| 53540 | TG 1177 0910 | Cropmarks of uncertain archaeological significance and date | Trapezoidal Enclosure?, Polygonal Enclosure? | undated cropmarks |
| 53541 | TG 0999 0967 | Site of two possible World War Two bomb craters | Bomb Crater? | 20th century |
| 53546 | TG 1341 0989 | Site of undated trackway and linear boundaries | Trackway, Trackway, Road, Road, Field Boundary, Field Boundary | undated cropmarks |
| 53623 | TG 1007 1028 | Cropmark of an enclosure of possible later prehistoric or Roman date | Polygonal Enclosure, Square Enclosure, Field System? | undated cropmarks |
| Ovford Archao | alagultd | F1 | | 2 January 2010 |

3 January 2019



| NHER No. | Location | Name | Monument Type | Periods |
|----------------|--------------|--|---|-------------------|
| 53624 | TG 1004 1112 | Cropmark trackway of uncertain date | Trackway, Trackway, Trackway | undated cropmarks |
| 53627 | TG 1130 1145 | Cropmark enclosures of probable Roman date | Polygonal Enclosure?, Rectangular Enclosure, Ditch, Temporary Camp? | undated cropmarks |
| 53629 | TG 1241 1209 | World War Two weapon pits | Military Training Site, Weapons Pit, Practice Trench | 20th century |
| 53655 | TG 1322 1157 | Earthworks in grounds of Hill Farm House | Trackway, Hollow Way? | Post-medieval |
| 53656 | TG 1353 1115 | Possible World War Two weapon pits | Military Training Site?, Weapons Pit?, Pit | 20th century |
| 53661 | TG 1306 1055 | Earthworks of a probable post medieval woodland boundary | Boundary Ditch | Post-medieval |
| 53662 | TG 1335 1021 | Cropmark of undated field boundaries and ditches | Ditch, Field Boundary, Ditch, Field Boundary | undated cropmarks |
| 53679 | TG 1235 1091 | Cropmarks of at least one probable round barrow | Ring Ditch, Round Barrow | Bronze Age |
| 53626 | TG 1062 1253 | Cropmarks of undated fragmentary ditches | Ditch, Field Boundary, Trackway? | undated cropmarks |
| 53628 | TG 1243 1076 | Cropmark enclosures and fields of probable Roman date | Ditch, Rectangular Enclosure?, Rectangular Enclosure, Ditch, Field Boundary, Field Boundary, Settlement?, Settlement, Stock Enclosure?, Stock Enclosure?, Field System, Field System | undated cropmarks |
| 53682 | TG 1166 1040 | Cropmarks of undated ditches and former field boundaries | Ditch, Field Boundary | undated cropmarks |
| 53683 | TG 1171 1097 | Cropmarks of undated ditches and former field boundaries | Ditch, Field Boundary, Field System | undated cropmarks |
| 54365 | TG 1122 1049 | Cropmarks of a possible enclosure or post medieval field divisions | Rectangular Enclosure?, Enclosure?, Field Boundary? | undated cropmarks |
| 54359 | TG 1325 1126 | Cropmarks of probable medieval to post medieval land divisions | Rectangular Enclosure, Enclosure, Field Boundary?, Rectangular Enclosure, Enclosure | Medieval |
| 54362 | TG 1315 1226 | Cropmarks of undated ditches and former field boundaries | Ditch, Field Boundary, Ditch, Field Boundary | undated cropmarks |
| Oxford Archaec | logy Ltd | 52 | 3 January 2019 | |

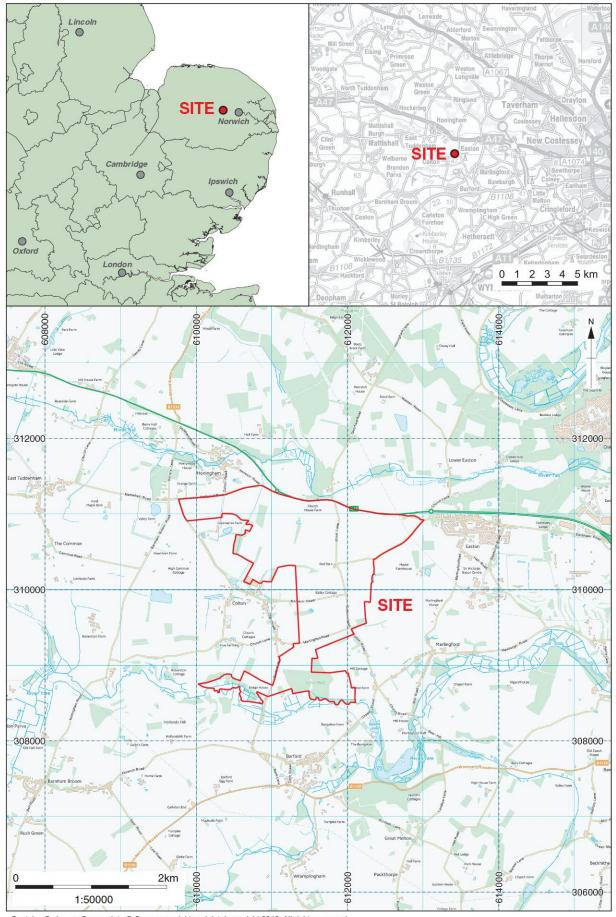


| NHER No. | Location | Name | Monument Type | Periods |
|----------|--------------|---|---|---|
| 54366 | TG 1101 0999 | Possible earthworks of boundaries and enclosures of uncertain date | Rectangular Enclosure?, Enclosure?, Field Boundary?, Enclosure, Rectangular Enclosure, Ditch, | undated cropmarks |
| | | | Enclosure | |
| 54360 | TG 1191 1162 | Cropmarks of undated ditches and possible trackway | Ditch, Field Boundary, Trackway?, Ditch, Field Boundary, Trackway? | undated cropmarks |
| 55155 | TG 0959 1121 | Pupil Referral Unit, formerly the village school, Mattishall Road | School, National School | Post-medieval |
| 56180 | TG 11 10 | Middle to Late Saxon strap-end and Late Saxon Stirrup terminal. | Findspot | Anglo-Saxon |
| 56390 | TG 1300 1093 | 19th century milestone marking Norwich 6 miles and Dereham 10 miles | Milestone | Post-medieval |
| 56391 | TG 1143 1116 | 19th century milestone marking Norwich 7 miles and Dereham 9 miles | Milestone | Post-medieval |
| 56392 | TG 1007 1183 | 19th century milestone marking Norwich 8 miles and Dereham 8 miles | Milestone | Post-medieval |
| 56404 | TG 0988 1121 | 19th century milestone marking Norwich 8 miles and Mattishall 3 miles | Milestone | Post-medieval |
| 56679 | TG 1140 0768 | Barford School | National School, School | Post-medieval |
| 57009 | TG 1058 0923 | Former Colton School | School, House | Post-medieval |
| 57044 | TG 1353 1083 | The Old School | School, House | Post-medieval |
| 57243 | TG 1295 0889 | The Old School House, Marlingford | National School, House, School | Post-medieval |
| 58435 | TG 09 12 | Roman and post-medieval finds | Findspot | Roman, Post-medieval |
| 58436 | TG 09 12 | Roman and post-medieval metal objects | Findspot | Roman |
| 60739 | TG 11 07 | Medieval scabbard chape | Findspot | Medieval |
| 60470 | TG 11 11 | Neolithic/Bronze Age, Middle/Late Saxon, medieval and post-medieval finds | Findspot | Neolithic, Anglo-Saxon, Medieval, Post-medieva |
| 61656 | TG 1301 1080 | ?Prehistoric, Late Saxon and undated features | Ditch, Pit, Pit, Ditch, Findspot | Bronze Age, Anglo-Saxo |



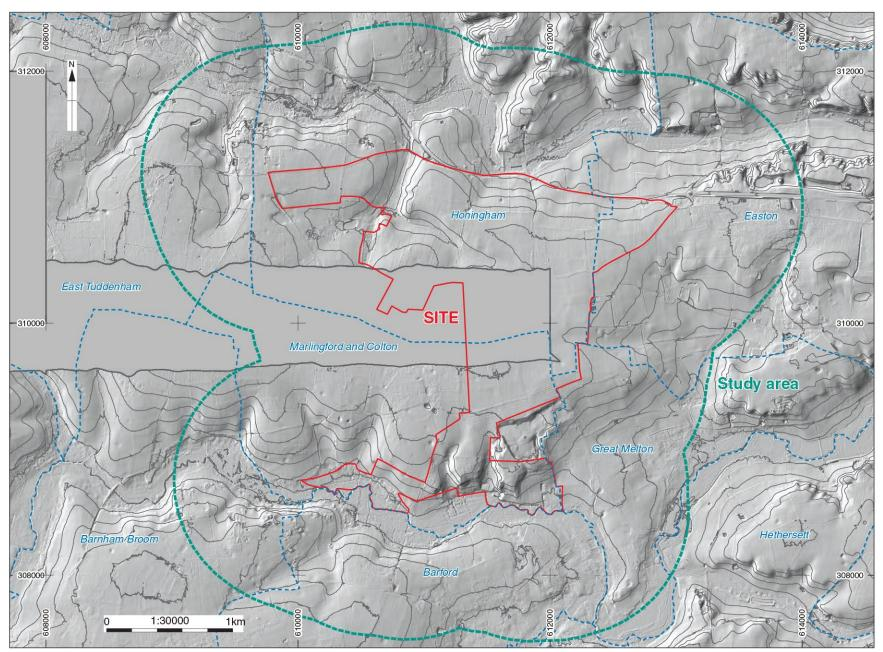
APPENDIX B BIBLIOGRAPHY

- Bates, S. 2006. An Archaeological Strip and Record Excavation at Longdell Hills, Easton, Norfolk. NAU Archaeology.
- Blackbourn, K. (2016) *Prehistoric occupation, field systems and Roman cremations at Honingham Thorpe Farms, Norfolk. Archaeological Evaluation*. Unpublished Oxford Archaeology East Report No. 1989.
- Boyle, M. 2004. An Archaeological Strip and Record Excavation at Longdell Hills, Easton, Norfolk. Interim Report. Norfolk Archaeological Unit.
- Boyle, M. 2006. An Archaeological Strip and Record Excavation at Longdell Hills, Easton, Norfolk. Phase 4 Interim Report. NAU Archaeology.
- CIFA 2014 Standard and guidance for historic environment desk-based assessments Chartered Institute for Archaeologists.
- Crowson, A. (2016) *Land to the west of Blind Lane, Honingham, Norfolk, NR9 5BU.* Unpublished NPS Archaeology Report no. 01-04-16-2-1301.
- Fairclough, J. (2014). Archaeological evaluation on land off Dereham Road, Easton, Norfolk. MOLA.
- Kain, R.J.P., Chapman, J. & Oliver, R. (2003). The Enclosure Maps of England and Wales, 1595-1918. Cambridge University Press.
- Mills, D. (2011, revised ed.) A Dictionary of British Placenames. Oxford University Press.
- Norfolk Landscape Archaeology (2009) *Norfolk's Historic Landscape Character: A Report on the Norfolk Historic Landscape Characterisation (HLC) Project.* English Heritage and Norfolk Museums & Archaeology Service.
- Robertson, D., Albone, J., Watkins, P., Percival, J.W., Hicling, S., Hamilton, H., Heywood, S., Shoemark, J., Tremlett, S and Jarvis, C. 2018. *Standards for development-led archaeological projects in Norfolk.* Norfolk County Council Environment Services
- Tate, W.E. and Turner, M.E. (1978). A Domesday of English Enclosure Acts and Awards Reading: The Library.
- Tatler, S. 2004. An Archaeological Strip and Record Excavation at Longdell Hills, Easton, Norfolk. Norfolk Archaeological Unit.
- Trimble, G. 2002a. Report on an archaeological evaluation at Longdell Hills, Easton, Norfolk. Norfolk Archaeological Unit.
- Trimble, G. 2002b. Report on an Archaeological Watching Brief at Longdell Hills, Easton, Norfolk. Norfolk Archaeological Unit.
- Trimble, G. 2004. An Archaeological Watching Brief at Londell Hills, Easton, Norfolk. Interim Report. Norfolk Archaeological Unit.



Contains Ordnance Survey data © Crown copyright and database right 2018. All rights reserved. Figure 1: Site location showing development area (red)





eos

east

east

Figure 2: Lidar map of the Site and Study Area (hillshade), with 5m contours overlaid and parish boundaries (blue)



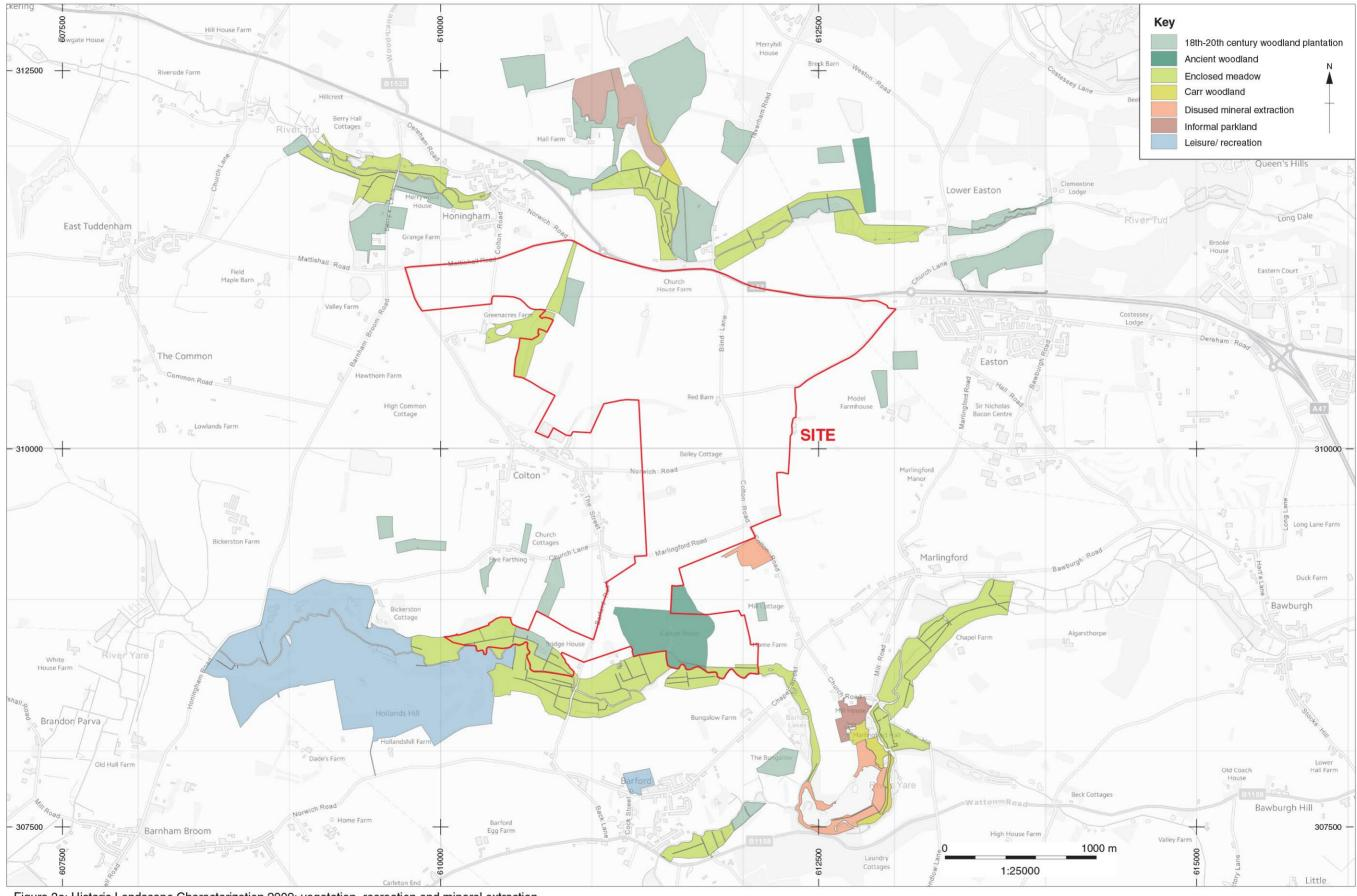
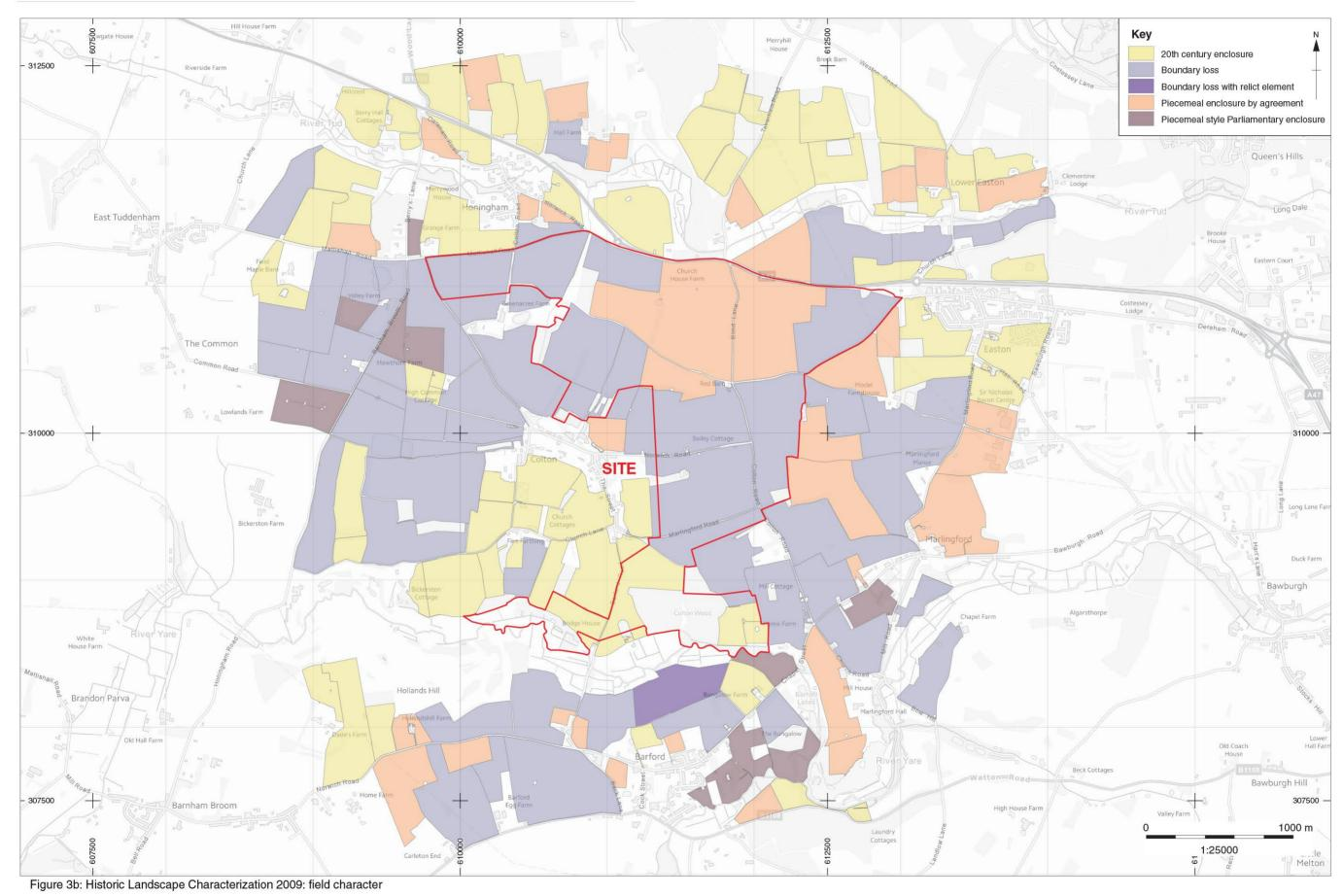


Figure 3a: Historic Landscape Characterization 2009: vegetation, recreation and mineral extraction

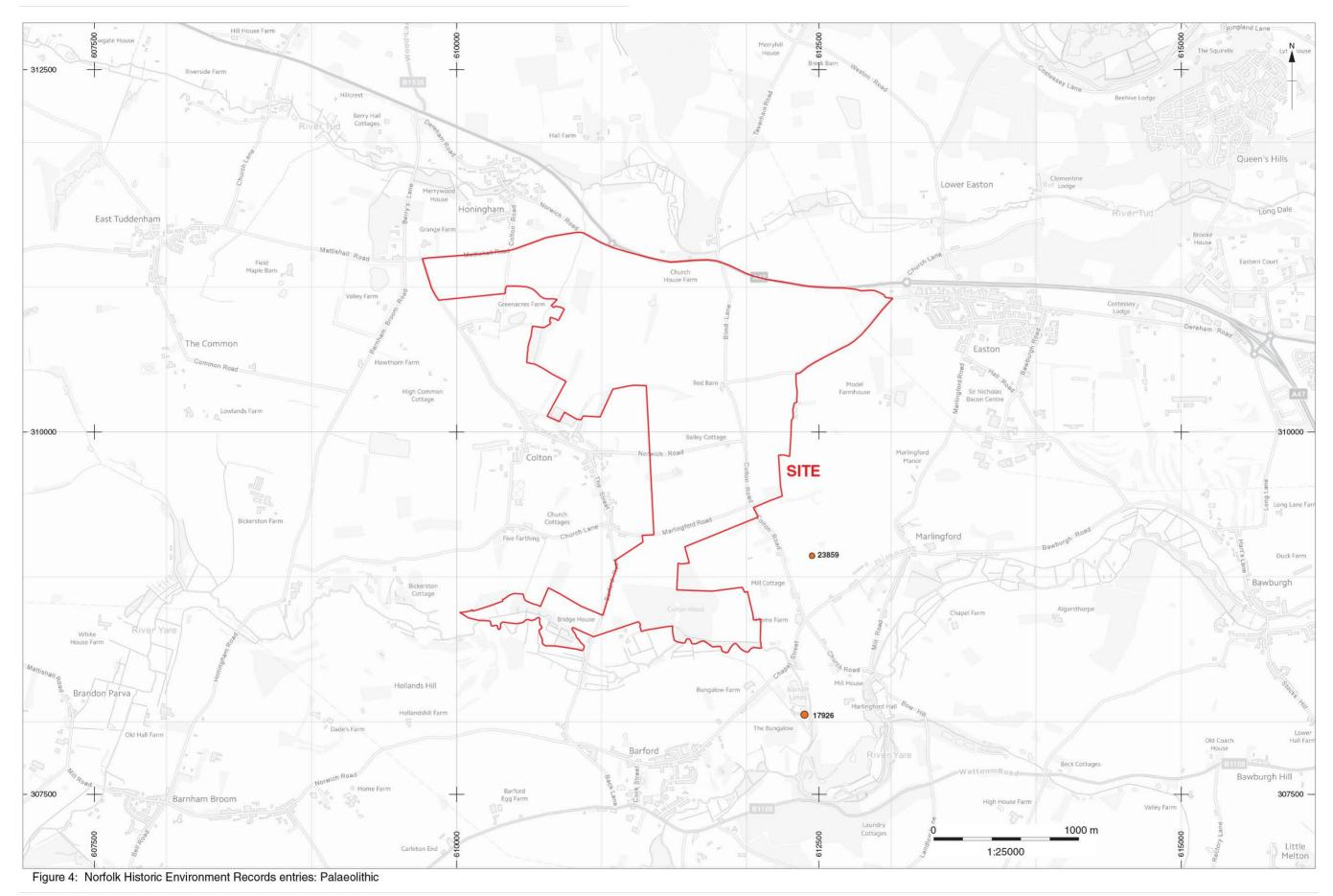
Report Number 2257





© Oxford Archaeology East

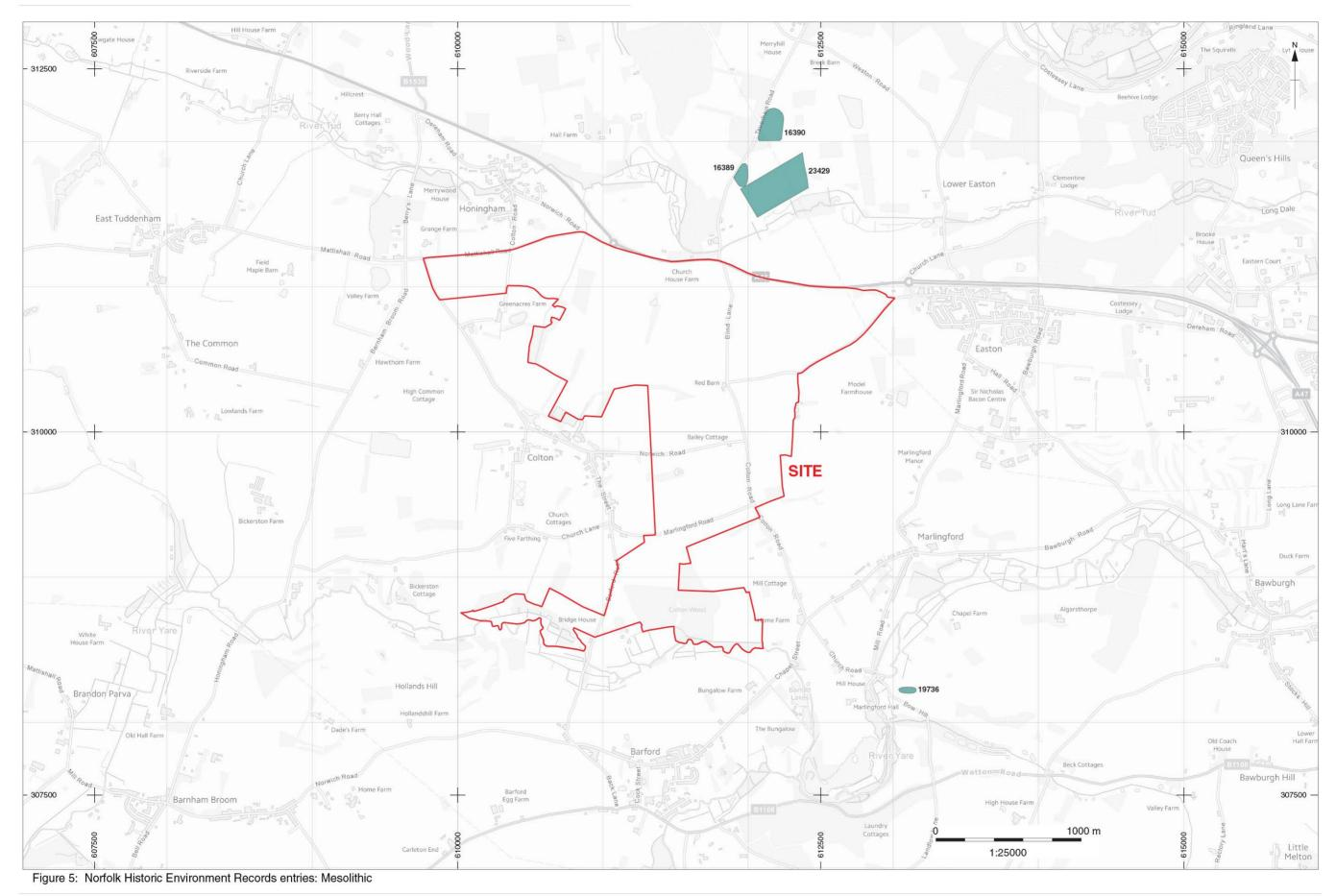




© Oxford Archaeology East

Report Number 2257





[©] Oxford Archaeology East

Report Number 2257



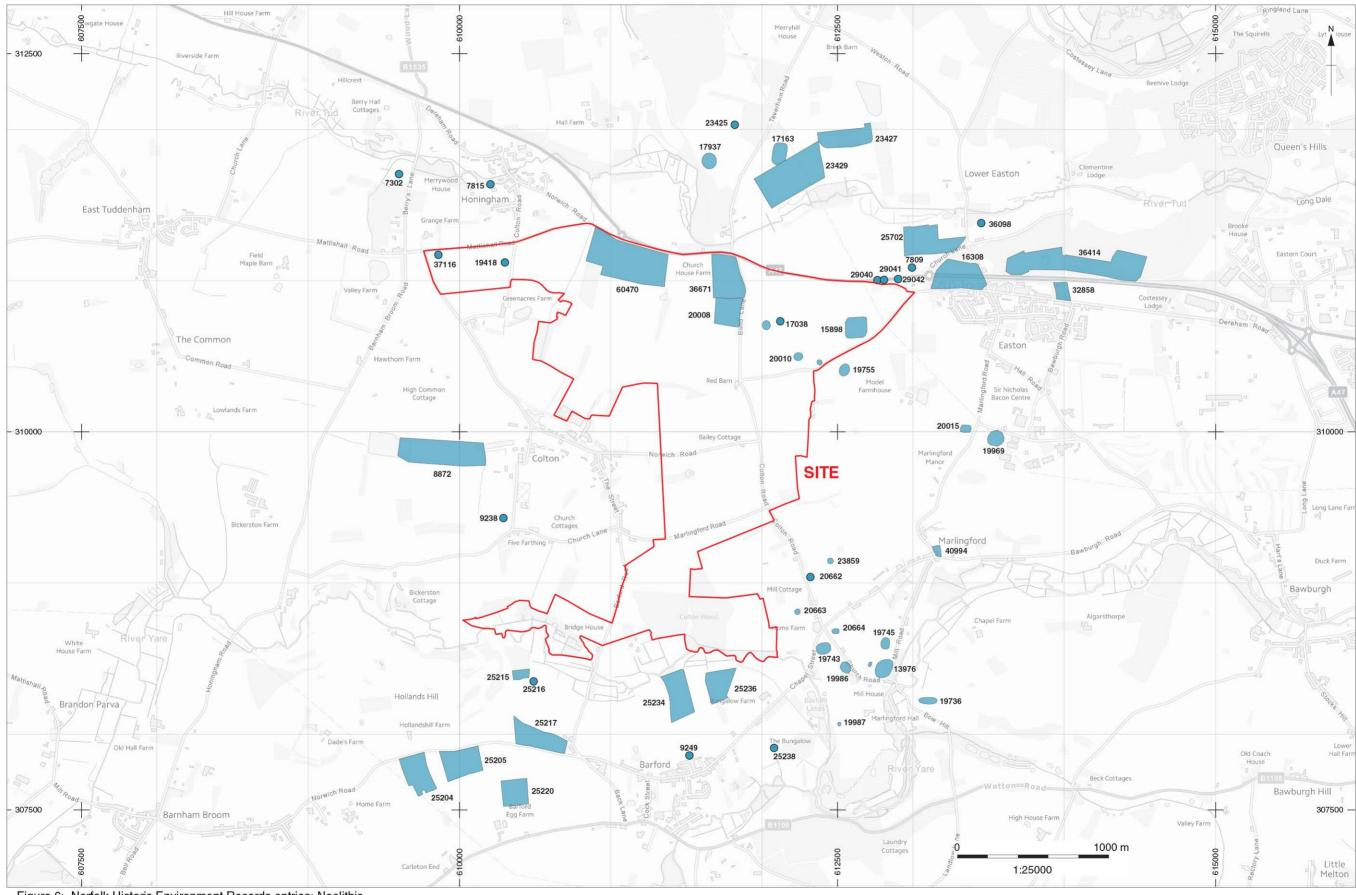
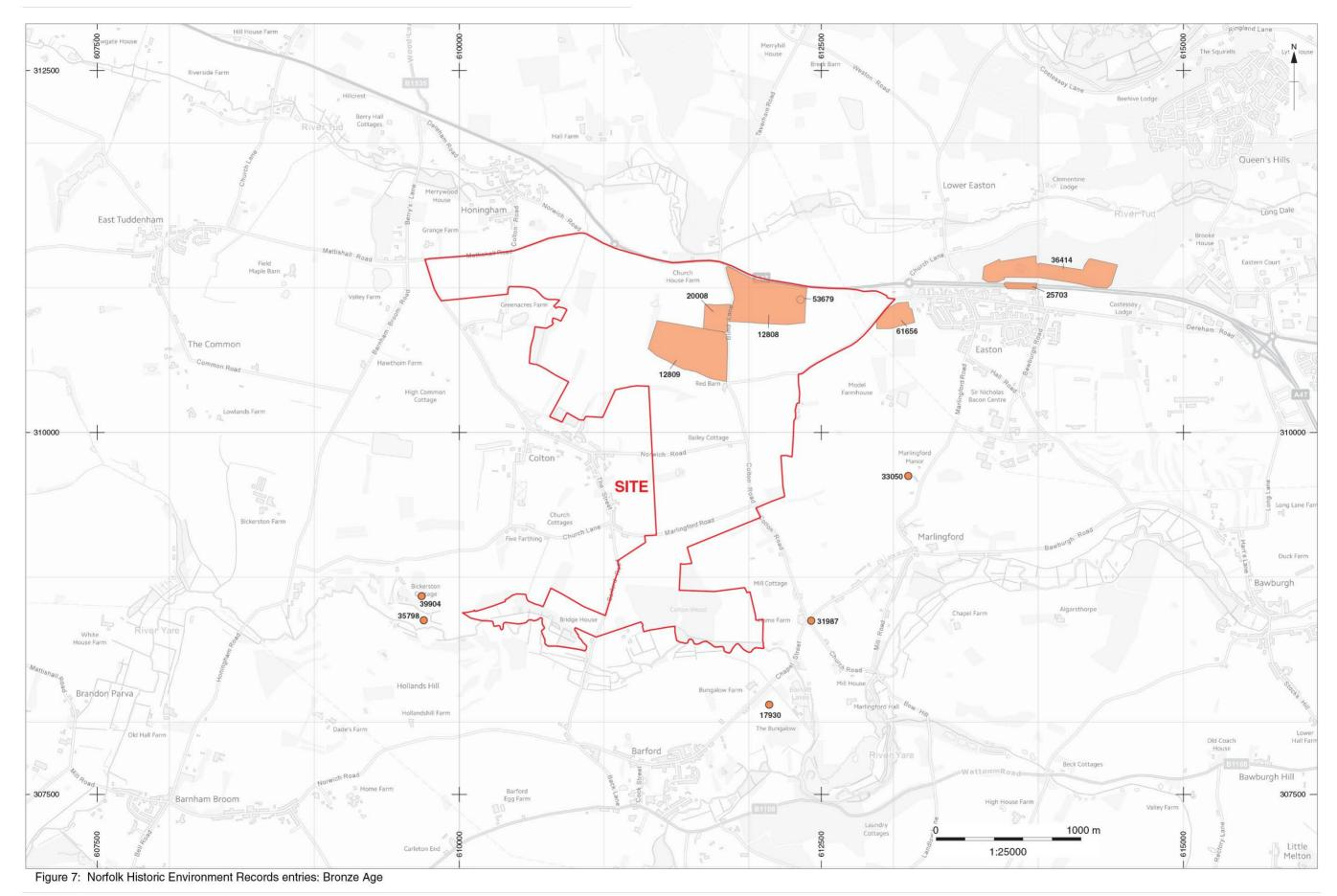


Figure 6: Norfolk Historic Environment Records entries: Neolithic

Report Number 2257





© Oxford Archaeology East

Report Number 2257



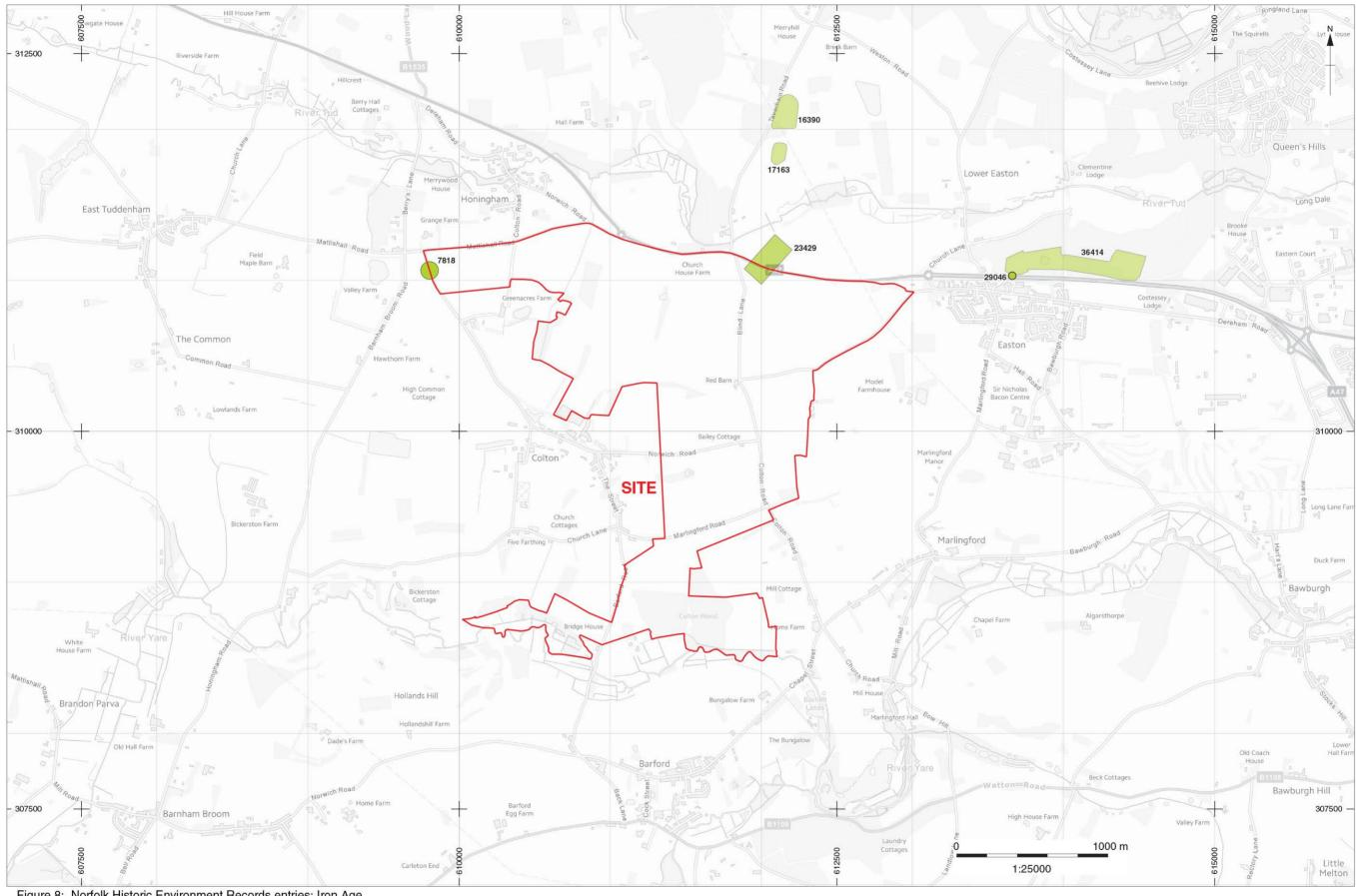
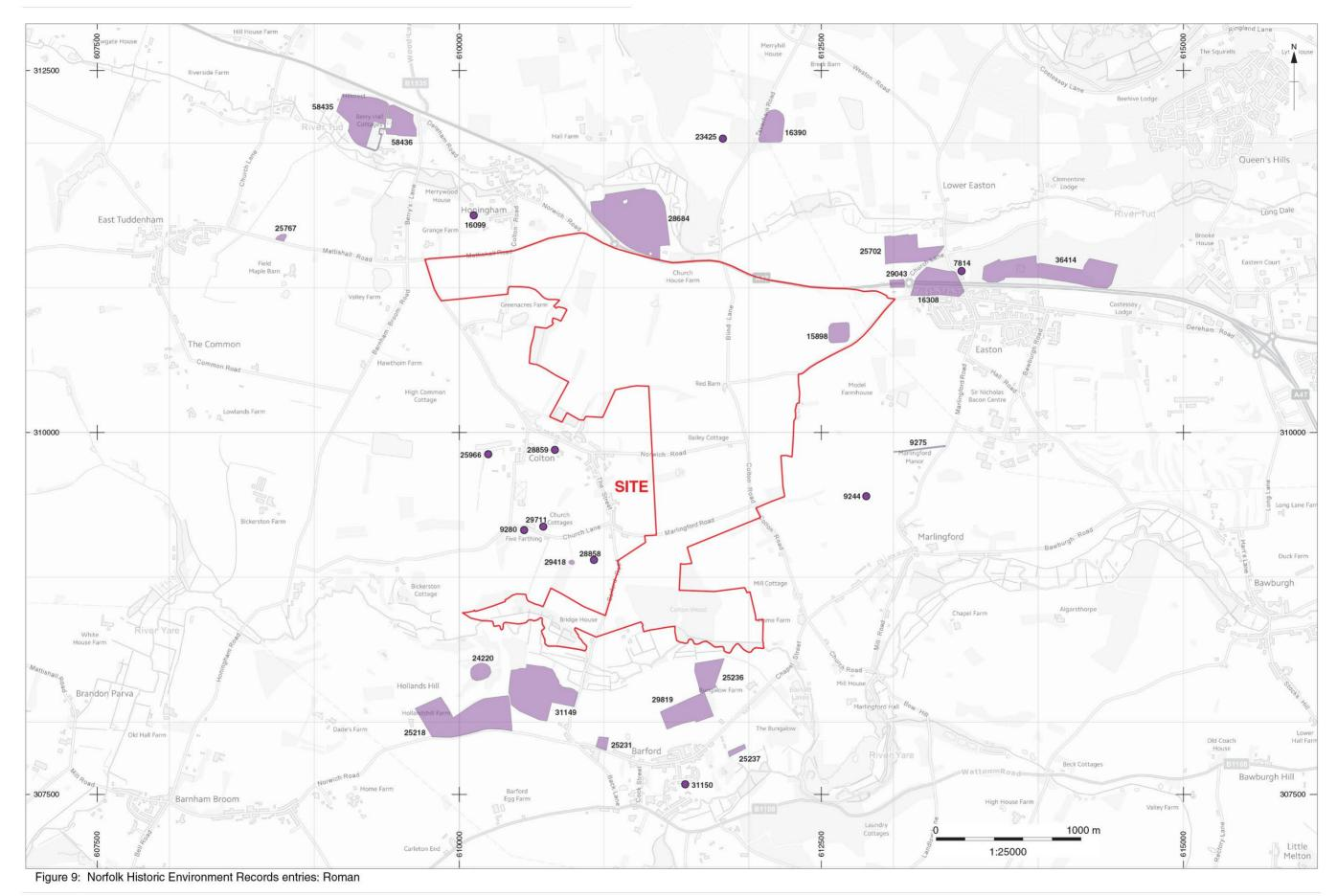


Figure 8: Norfolk Historic Environment Records entries: Iron Age

Report Number 2257

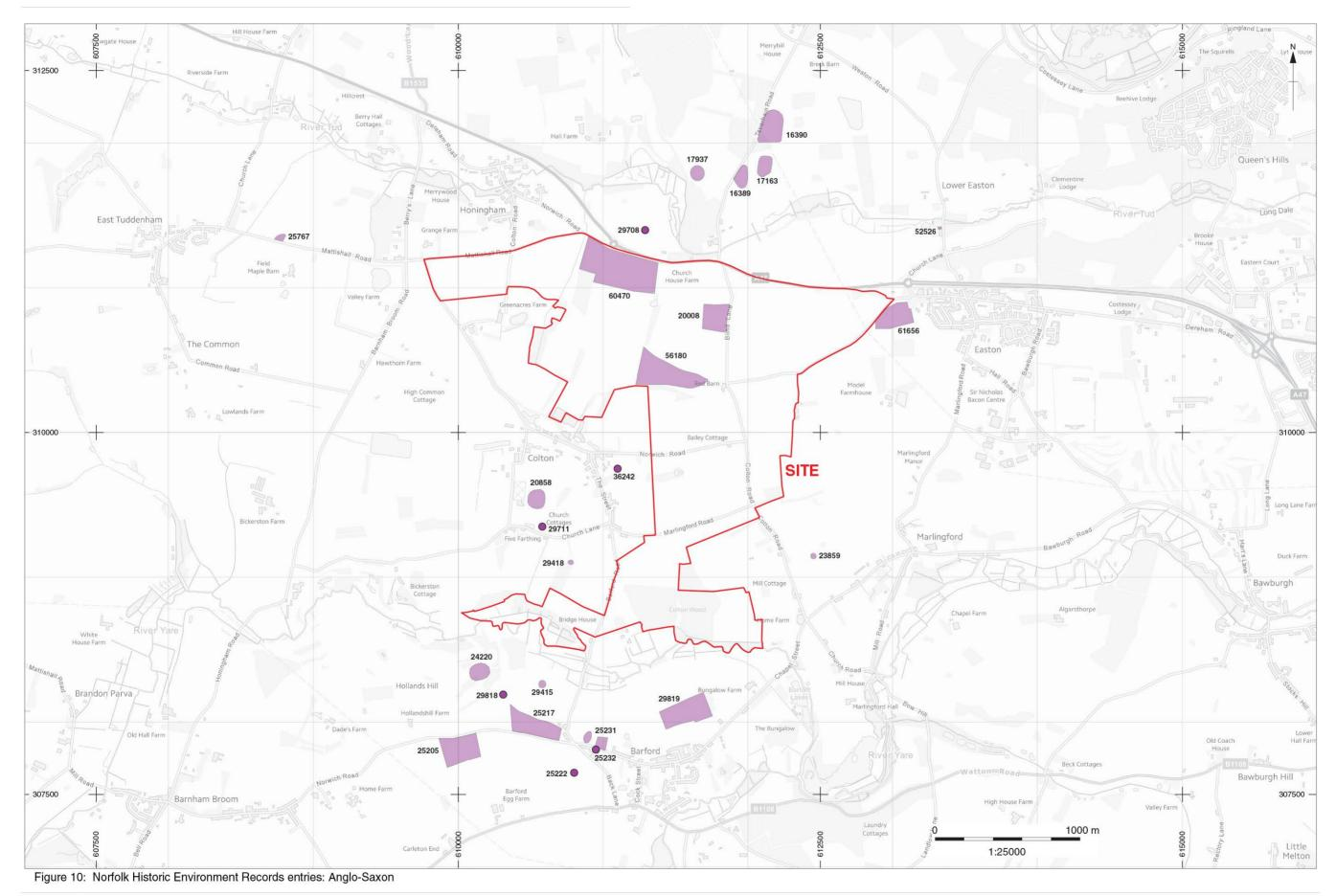




[©] Oxford Archaeology East

Report Number 2257





© Oxford Archaeology East

Report Number 2257



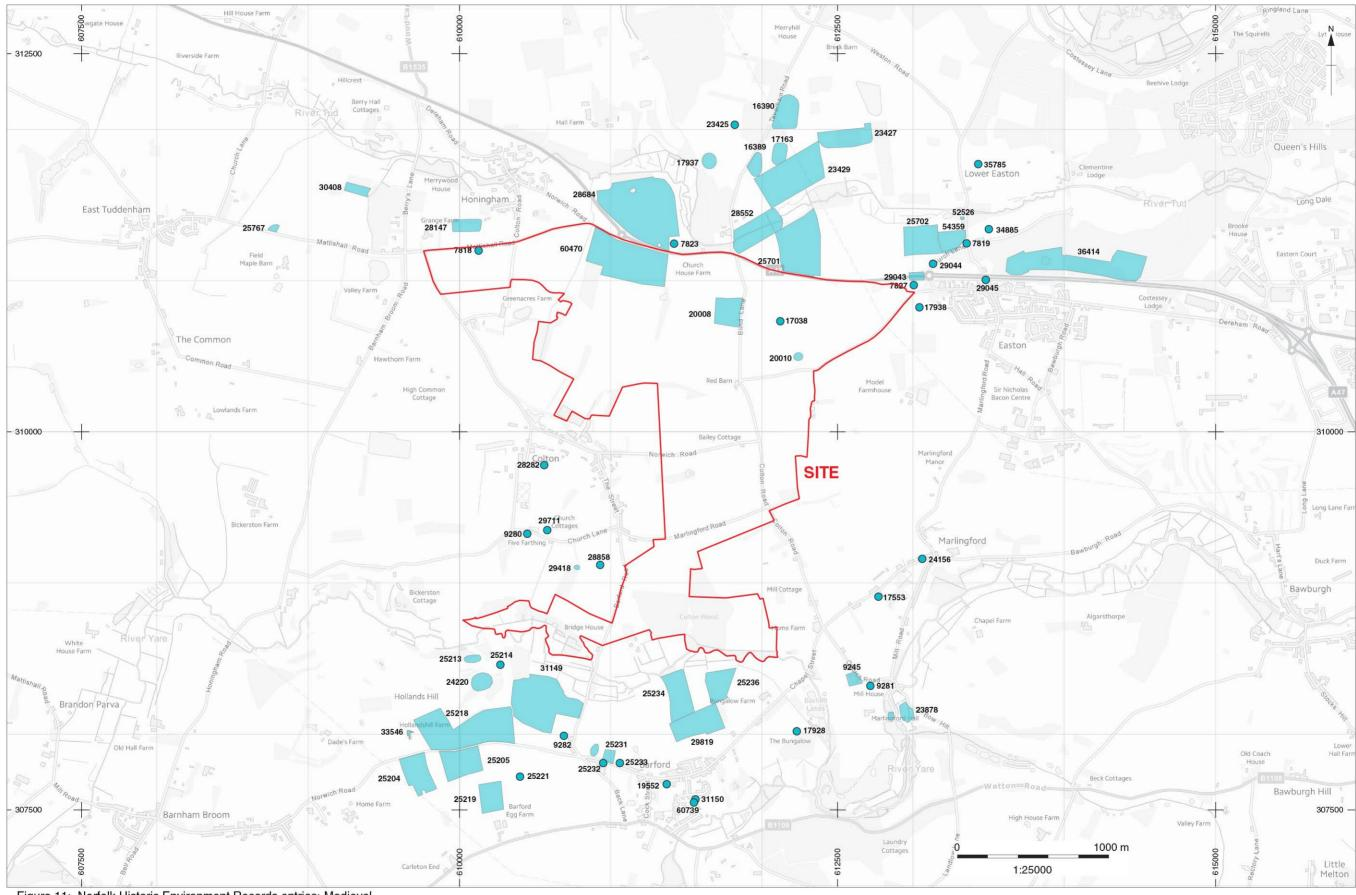
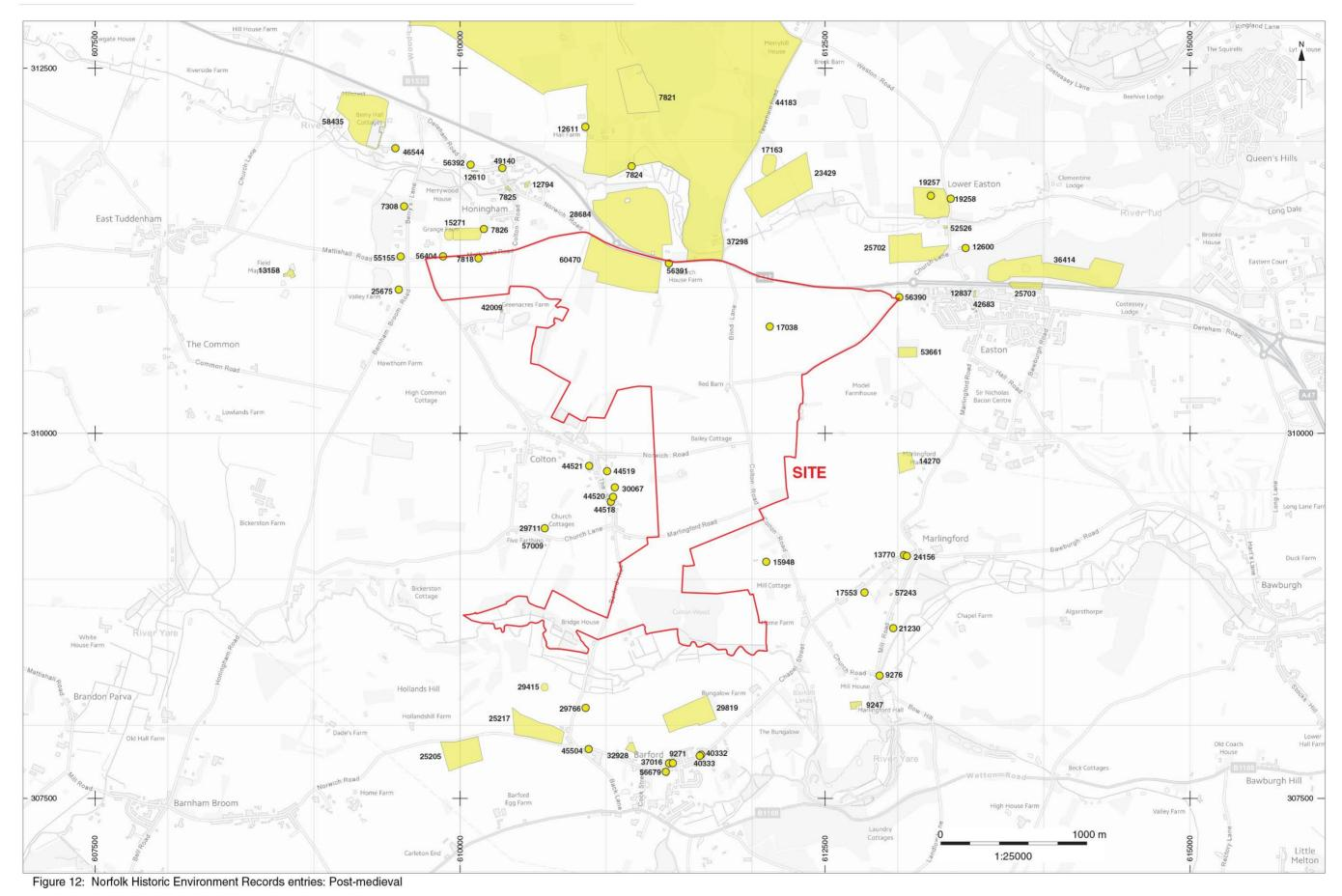


Figure 11: Norfolk Historic Environment Records entries: Medieval

Report Number 2257

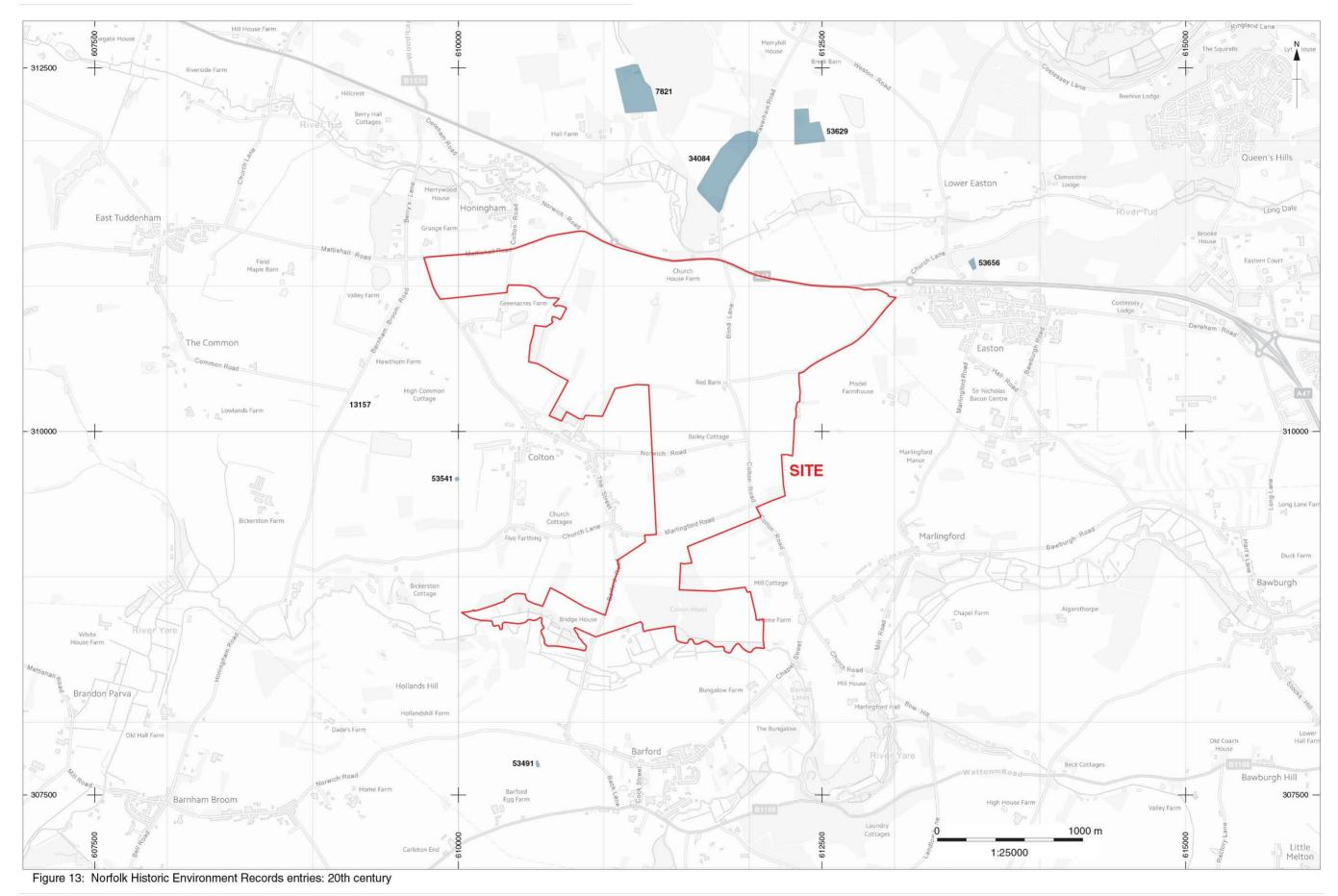




© Oxford Archaeology East

Report Number 2257





[©] Oxford Archaeology East

Report Number 2257



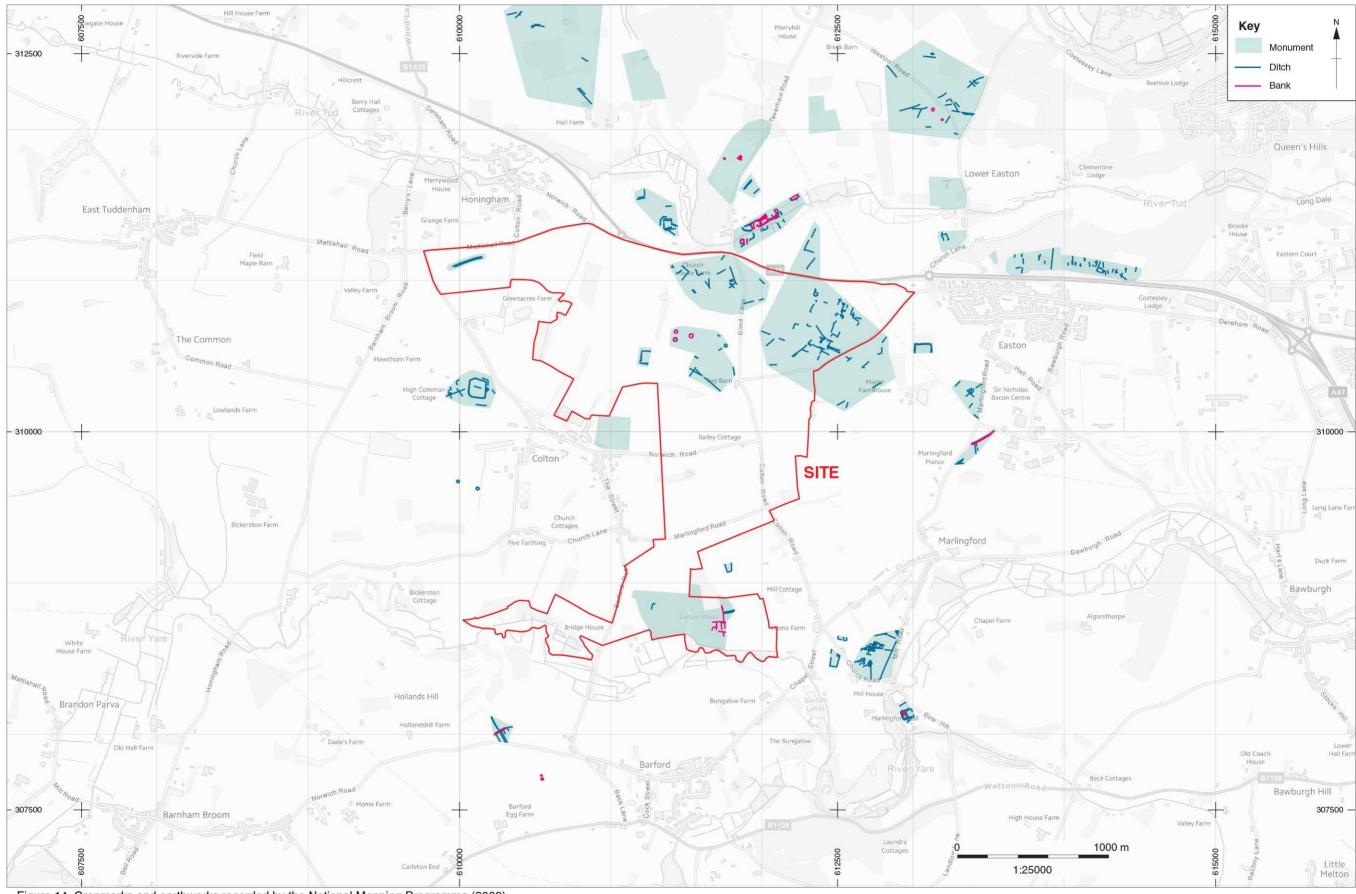
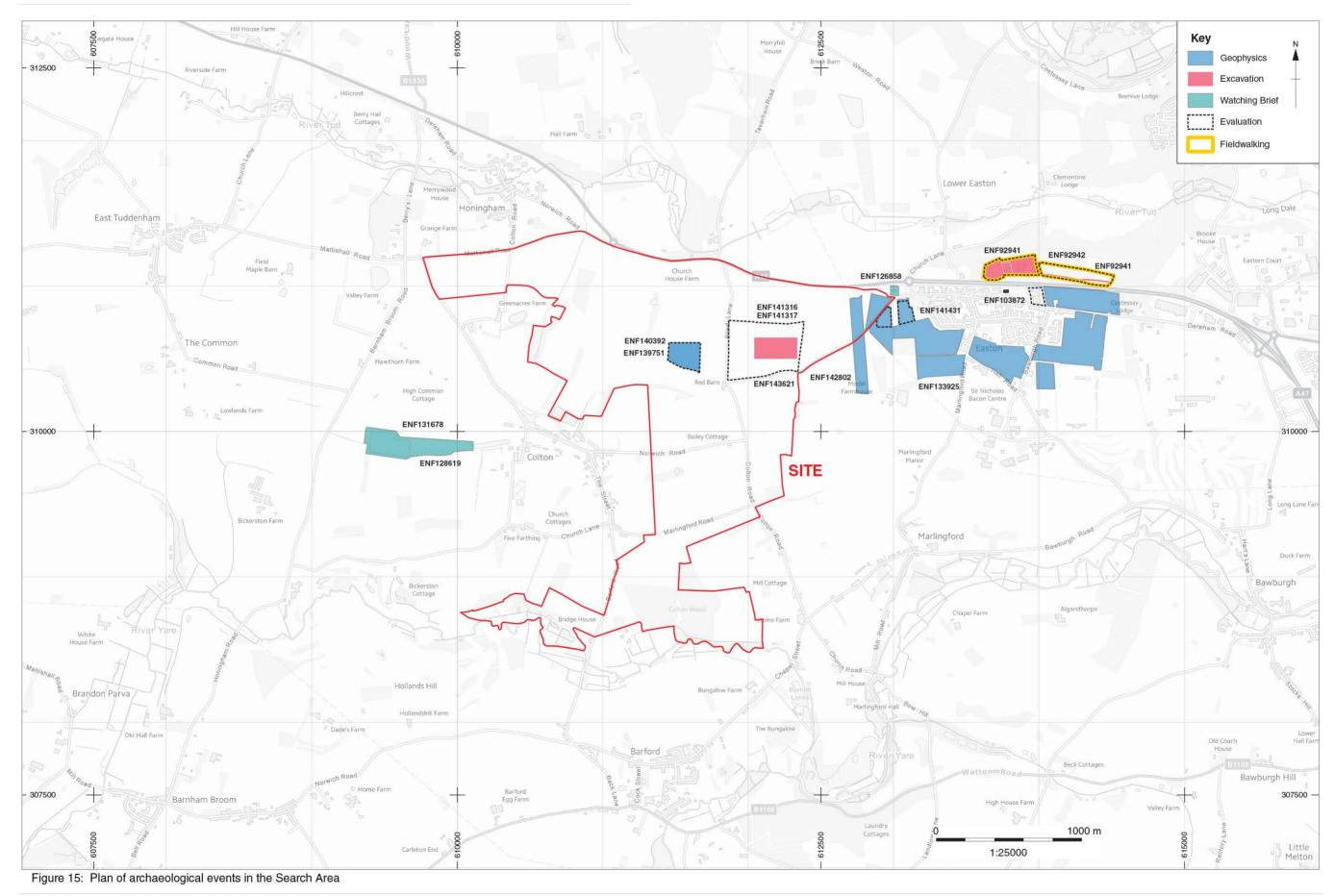


Figure 14: Cropmarks and earthworks recorded by the National Mapping Programme (2009)

Report Number 2257





Report Number 2257



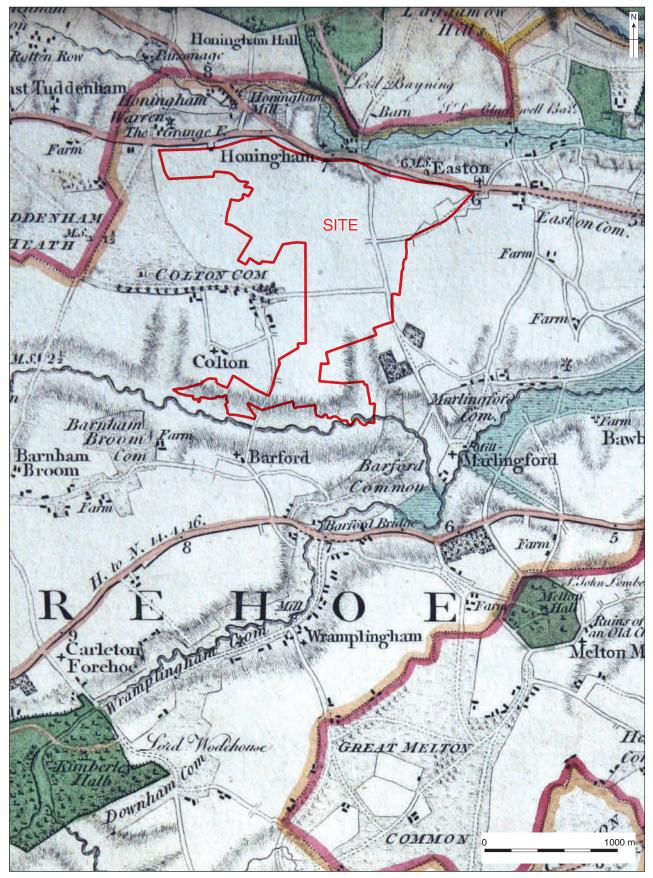


Figure 16: Detail from William Faden's map of Norfolk, 1797 (Norfolk Record Office RFM 1/6/2 1031X2)



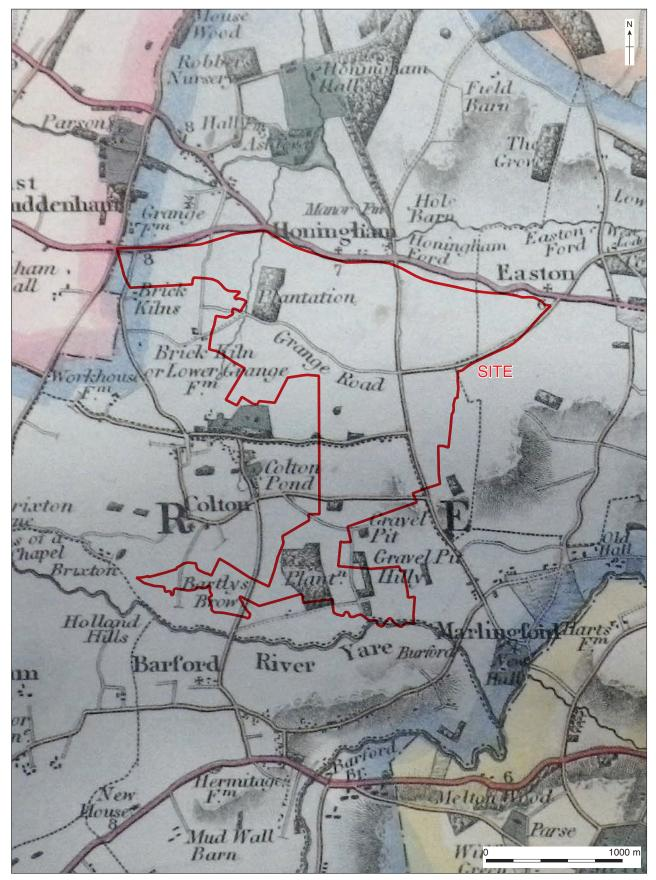
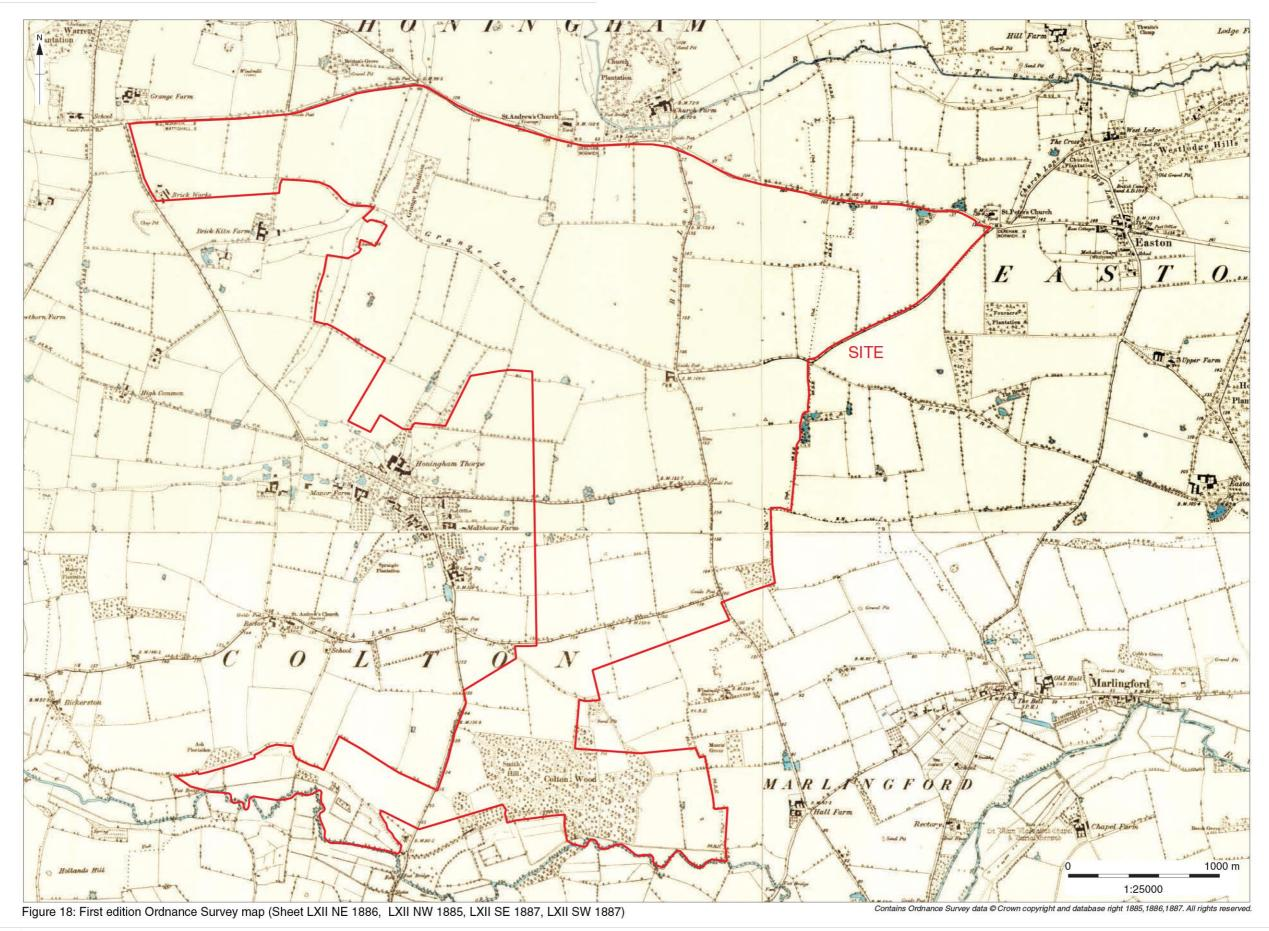


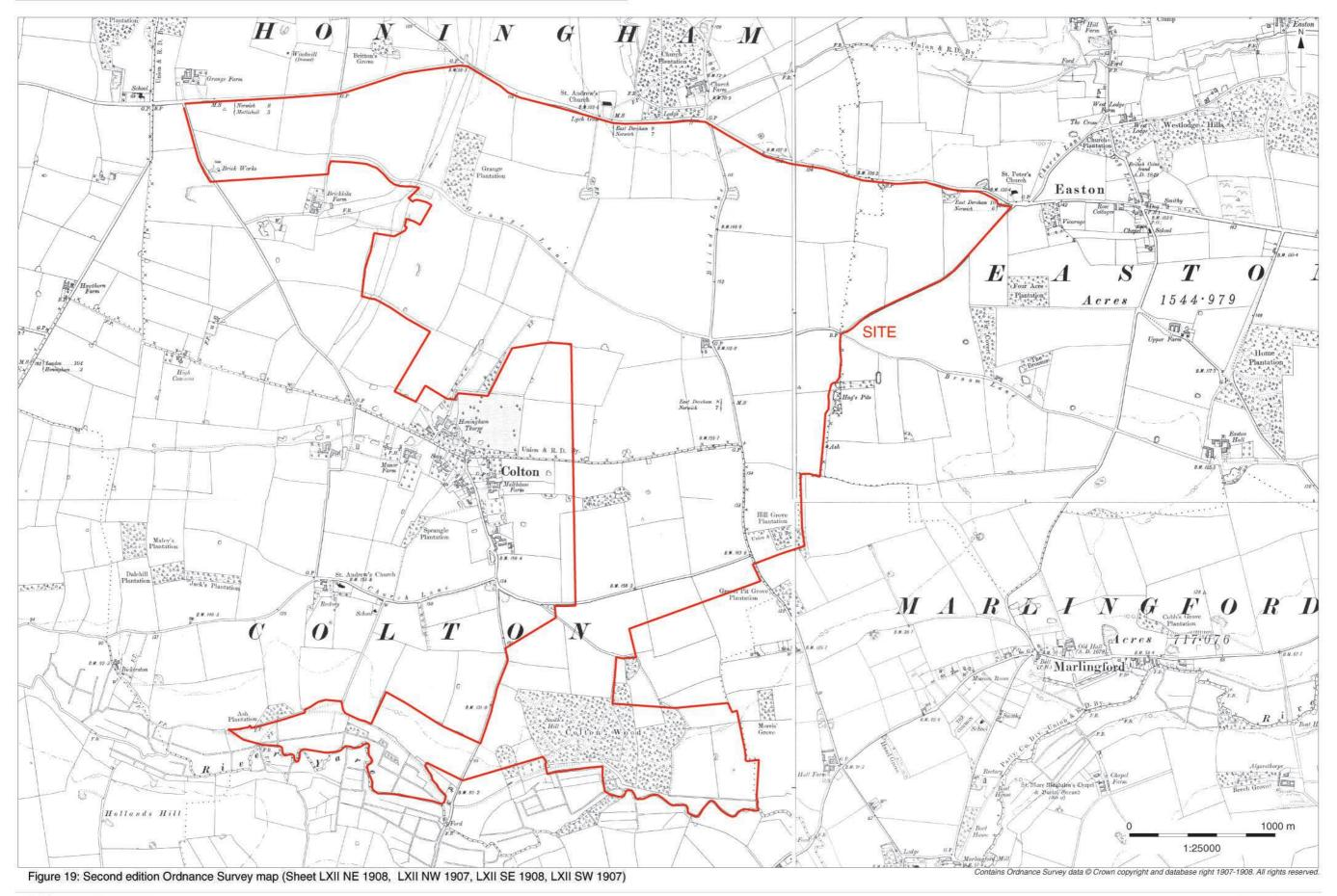
Figure 17: Detail from Andrew Bryant's map of Norfolk, 1826 (Norfolk Record Office RFM 1/6/2 1031X2)





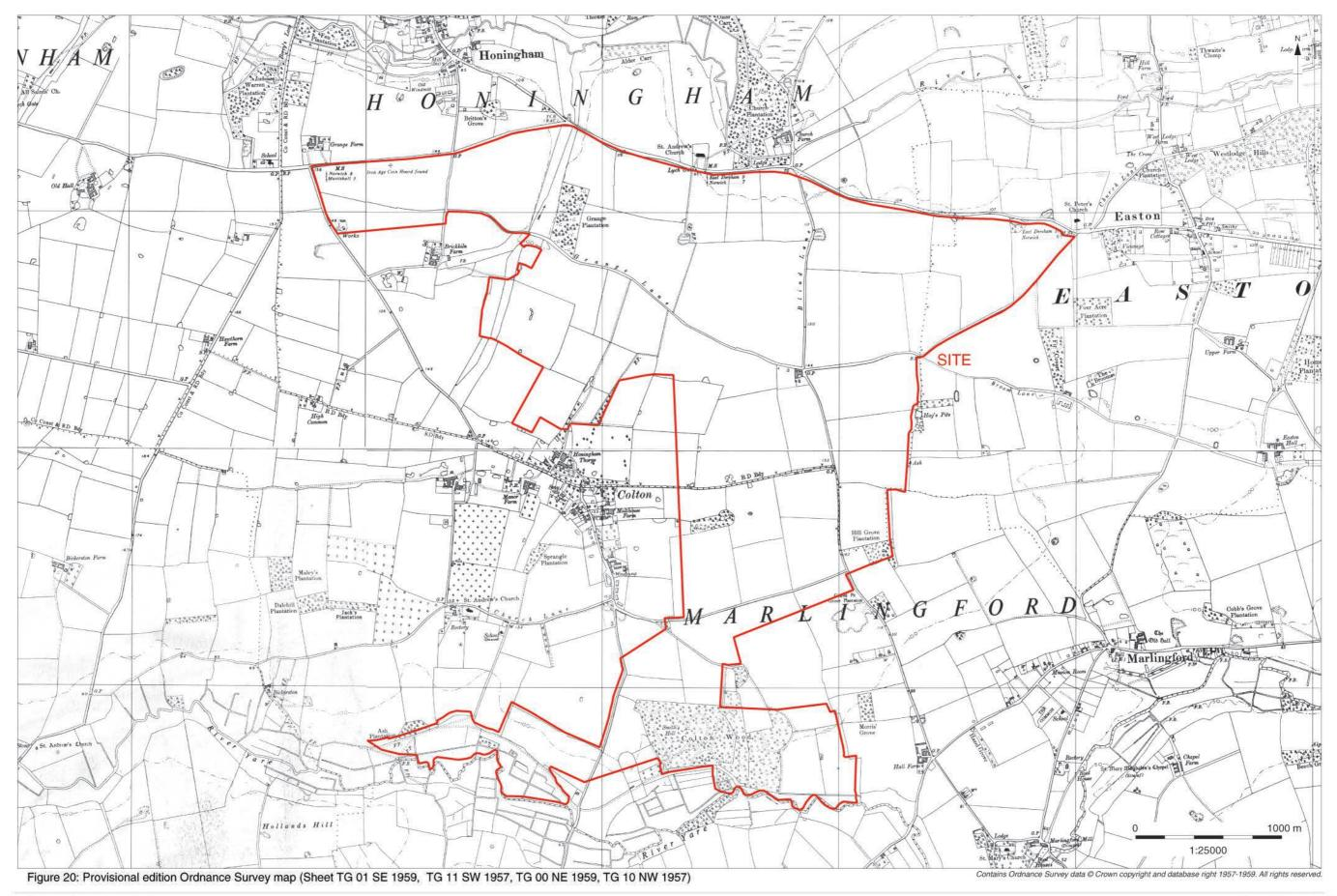
Report Number 2257





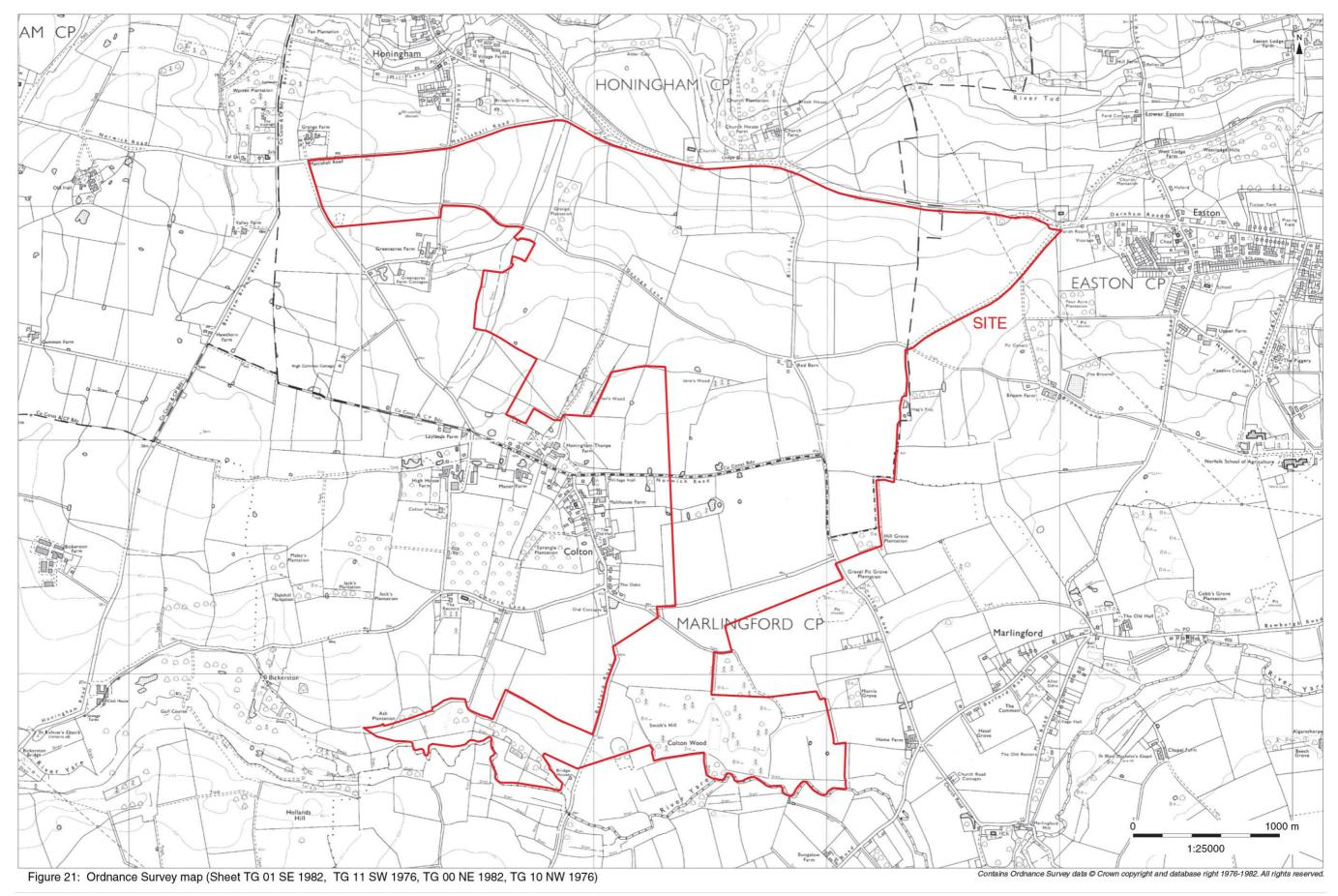
Report Number 2257





Report Number 2257





Report Number 2257





Figure 22: Detail from a Map of an Estate of Thomas Greene Esquire, 1743 (NRO BR 276/1/949)



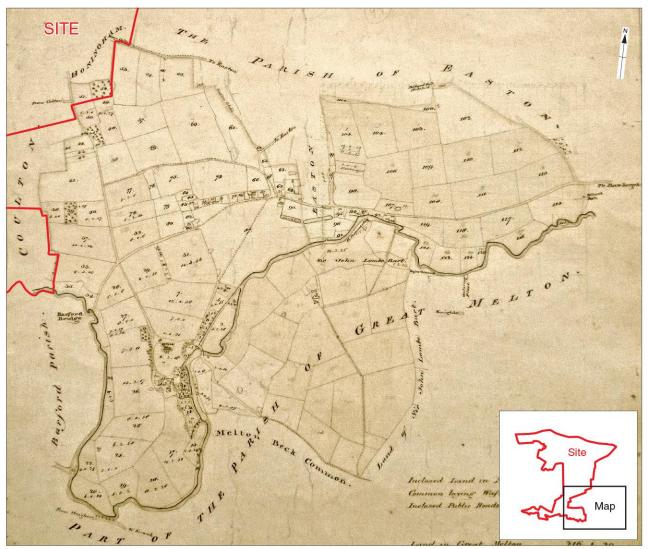


Figure 23: Marlingford Parish Map, 1812 (Norfolk Record Office NRS 4127)





Figure 24: Marlingford Inclosure Map, 1863 (Norfolk Record Office BR 276/1/1015/2)





Figure 25: A Map of the Estate of Isreal Long, Esquire, 1733 (Norfolk Record Office STA 875)



ΦΟ

east

eqst

Figure 26: Detail from the Colton Inclosure Map, 1801 (Norfolk Record Office C/ Sca 2/75)



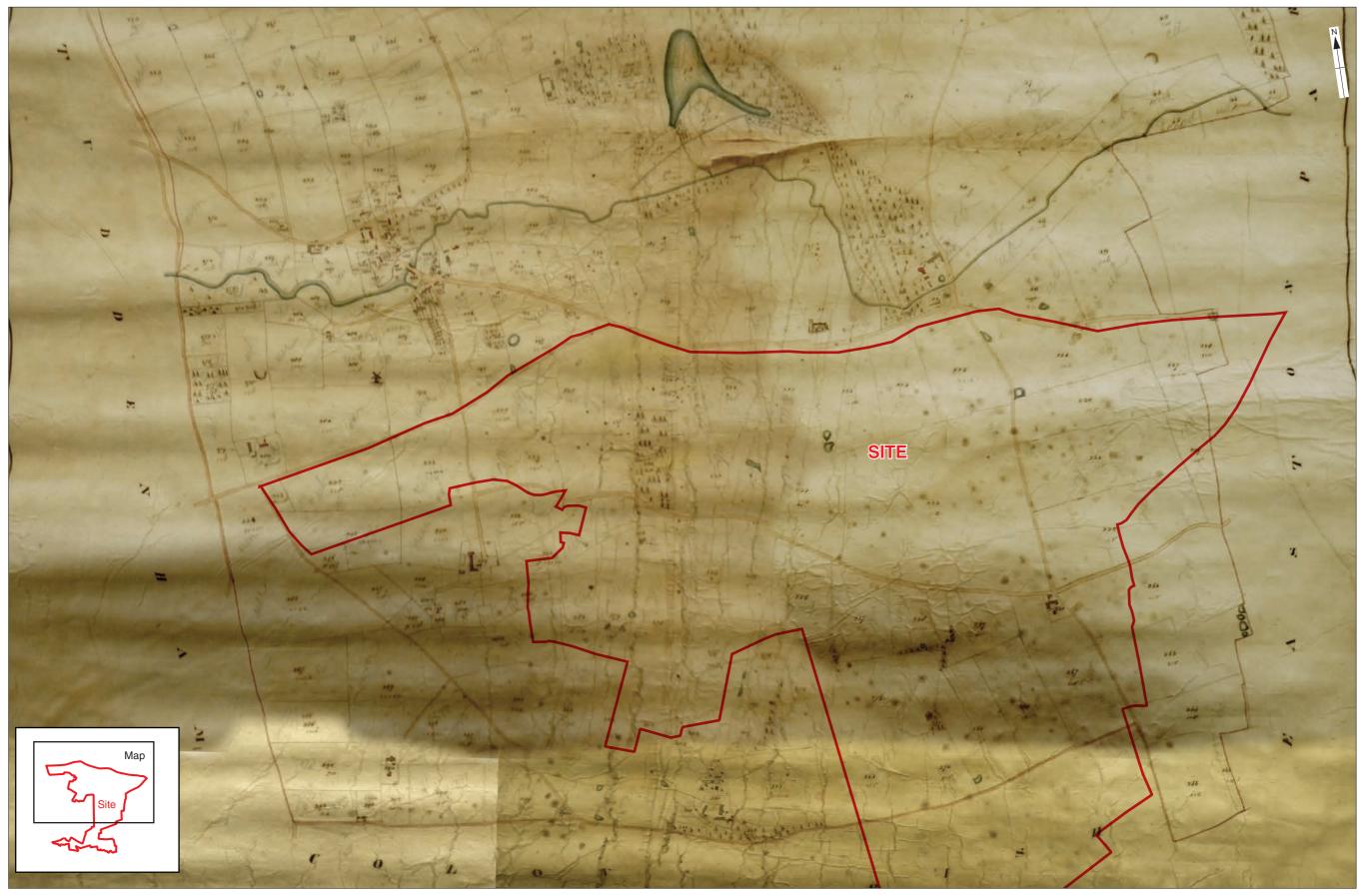


Figure 27 : Detail from the Honingham Tithe Map (1839) (Norfolk Record Office BR 276/1/257) © Oxford Archaeology East



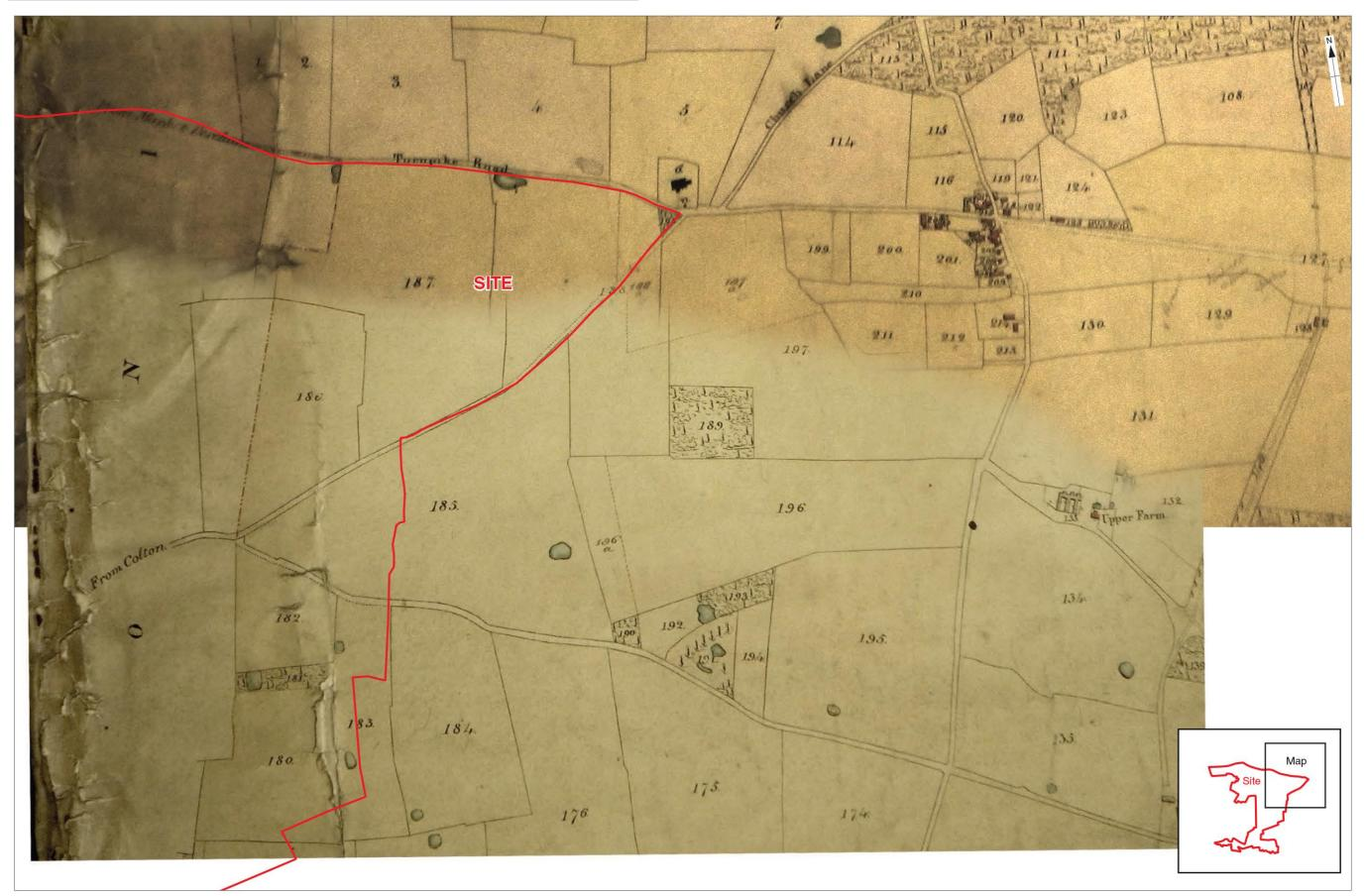


Figure 28: Detail from the Easton Tithe Map, early 19th century. (Norfolk Record Office DN/TA)



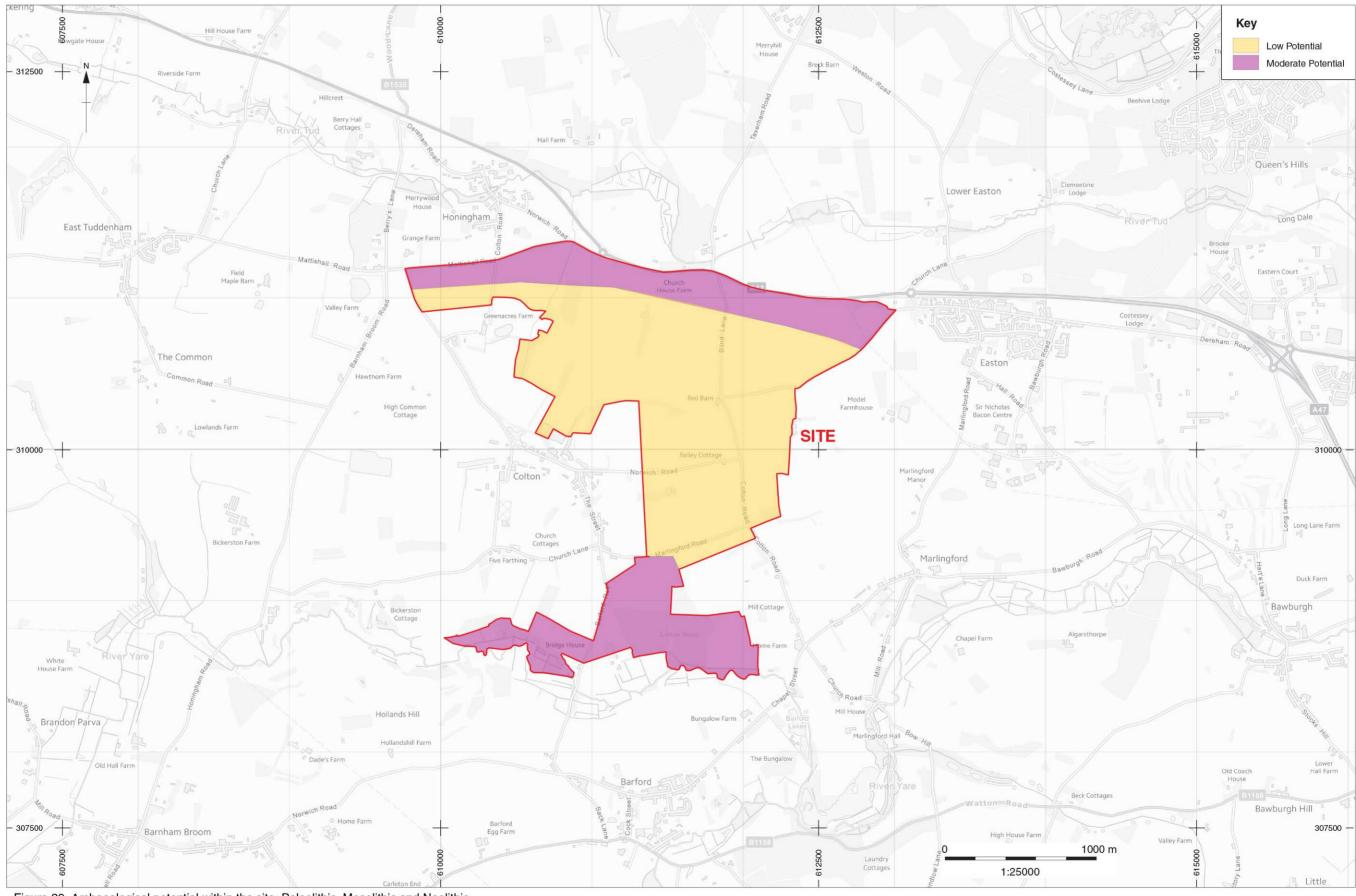


Figure 29: Archaeological potential within the site: Paleolithic, Mesolithic and Neolithic



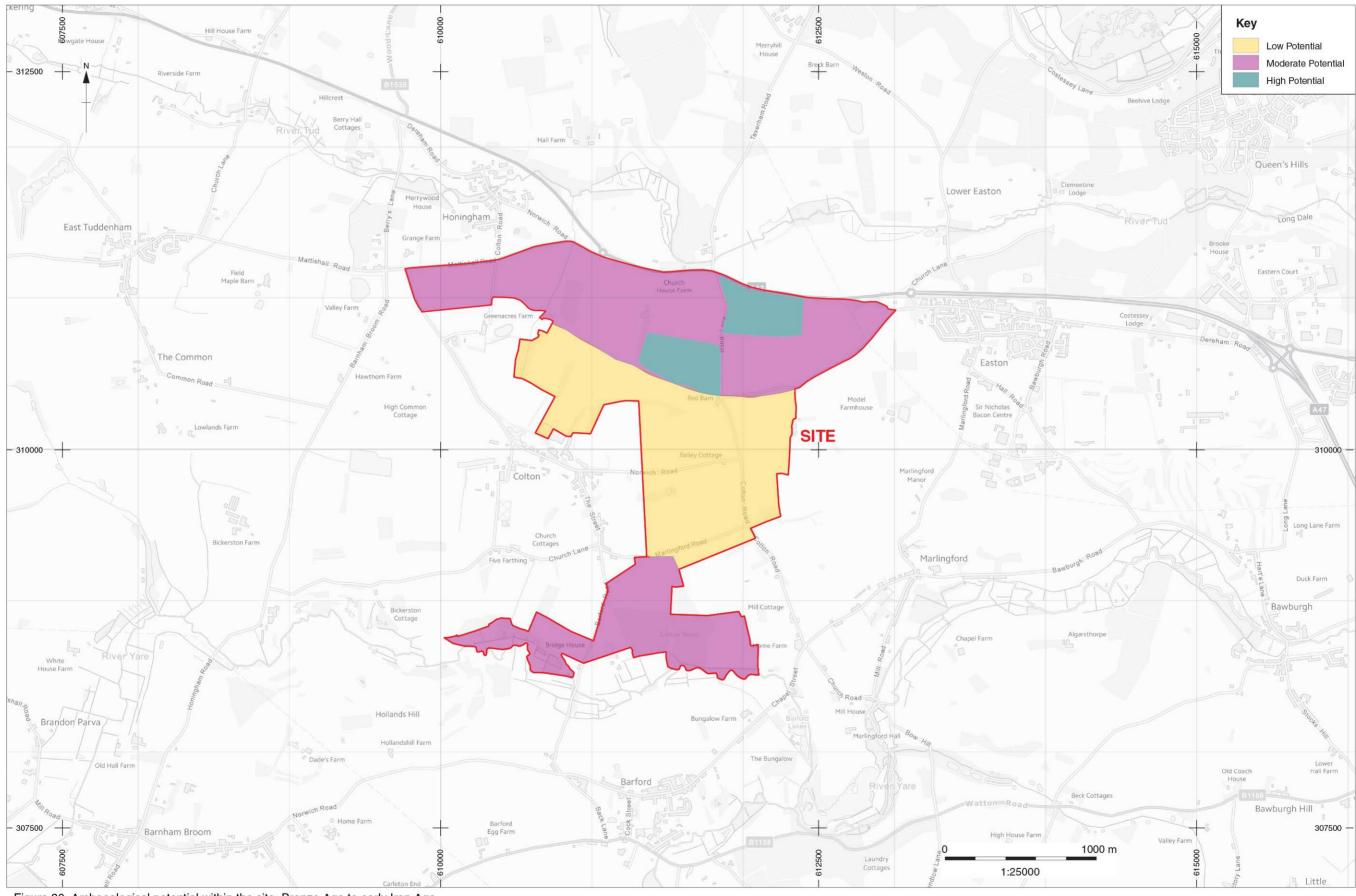


Figure 30: Archaeological potential within the site: Bronze Age to early Iron Age



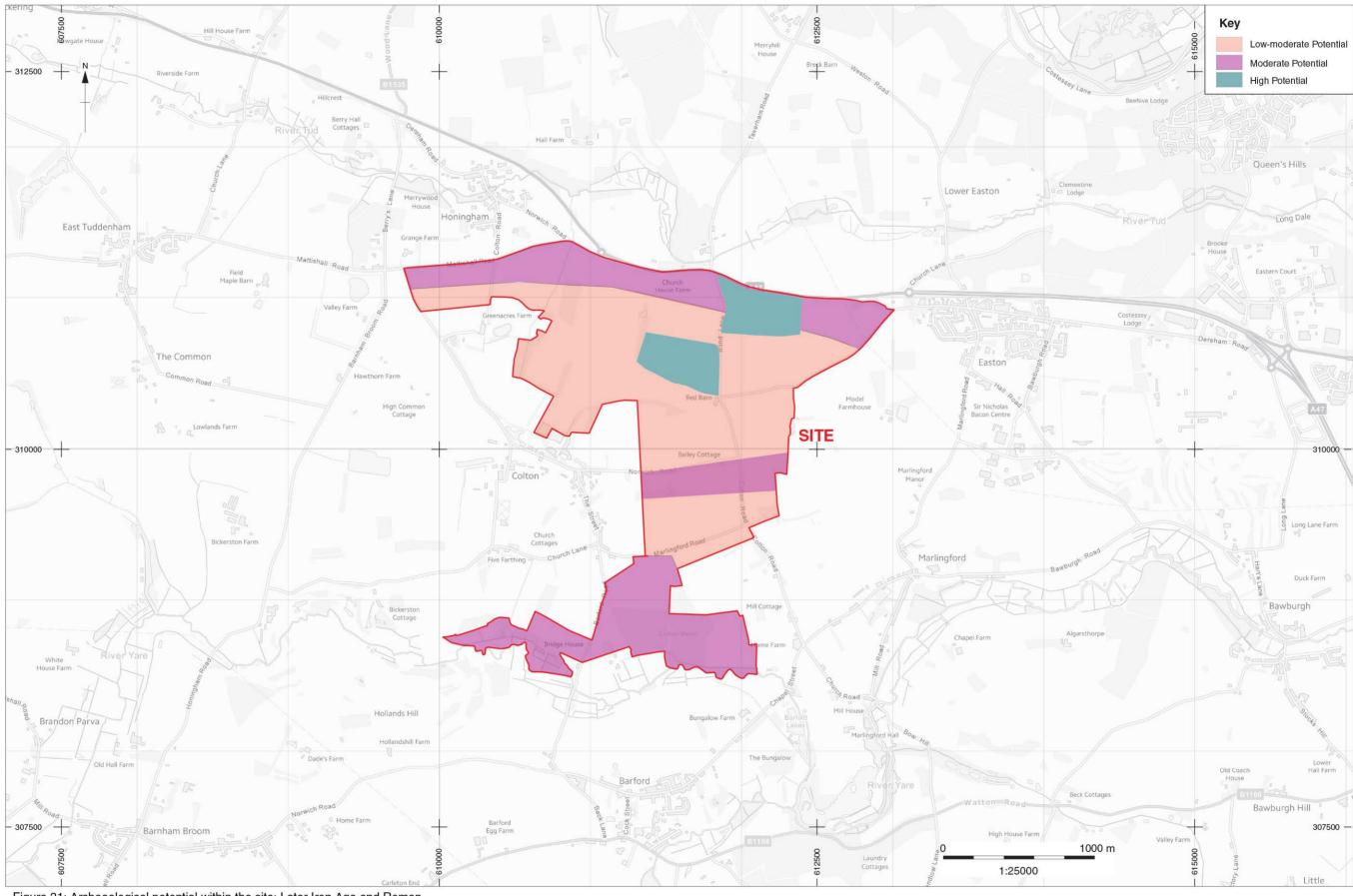
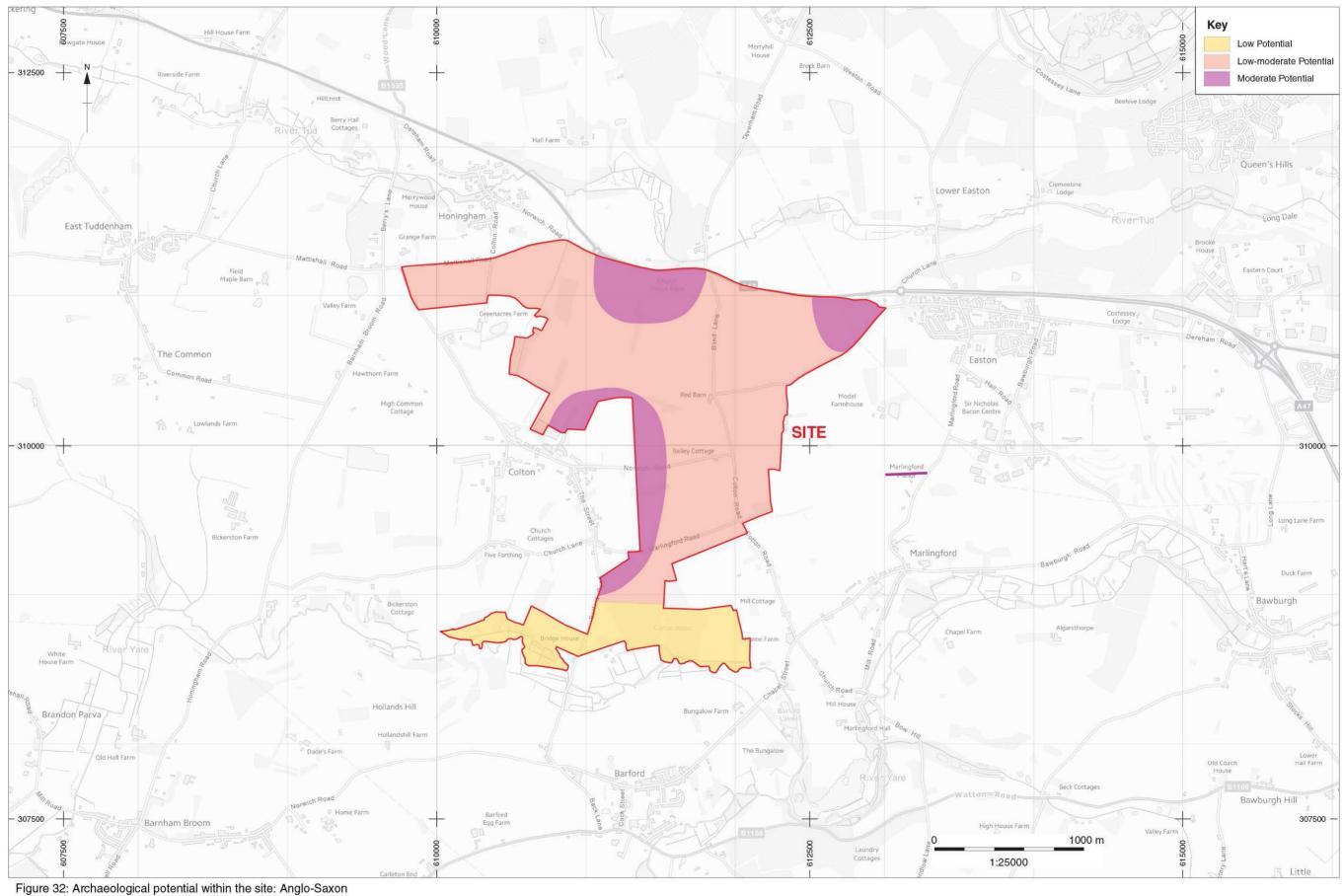


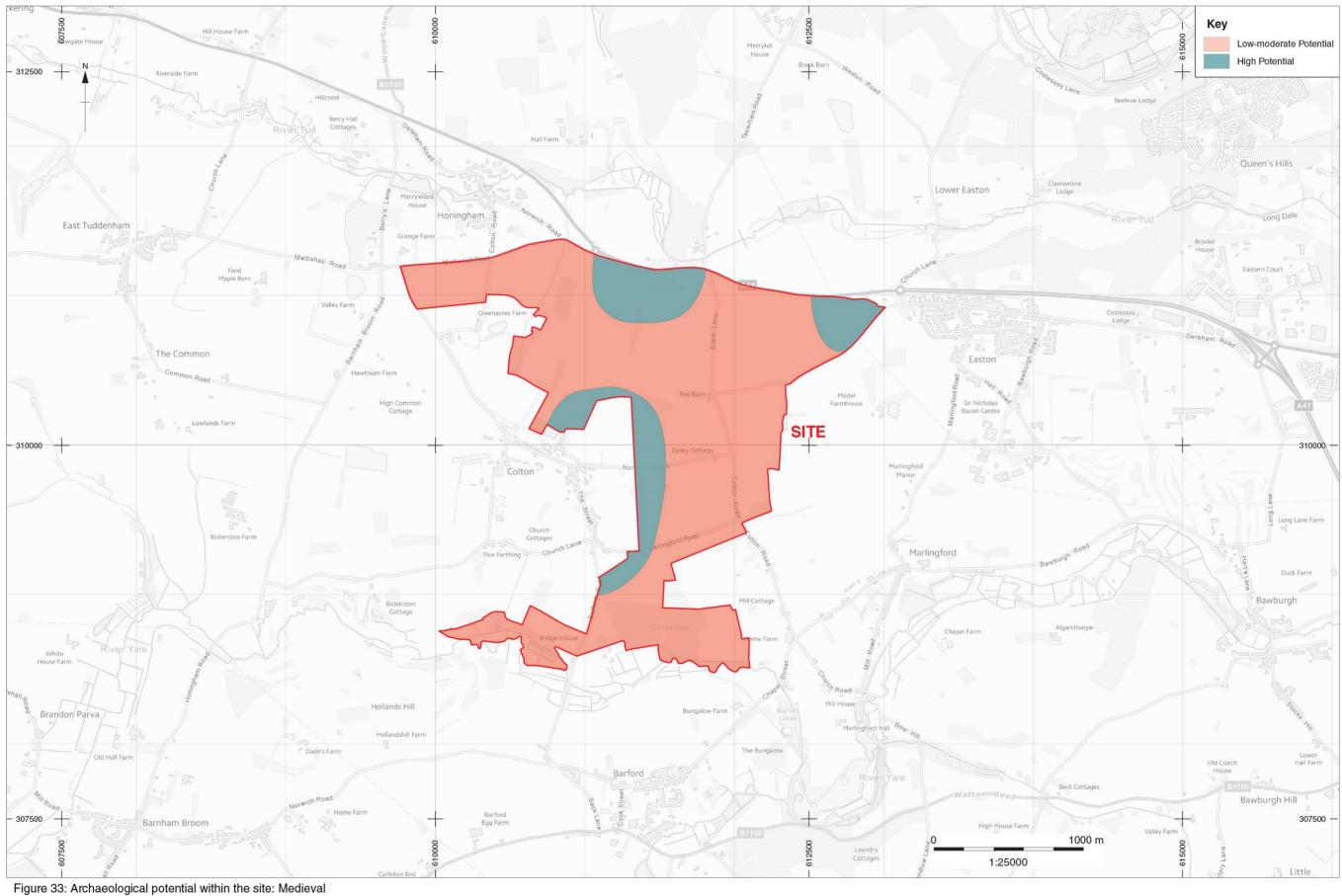
Figure 31: Archaeological potential within the site: Later Iron Age and Roman

Report Number 2257









rigure so. Archaeological potential within the site



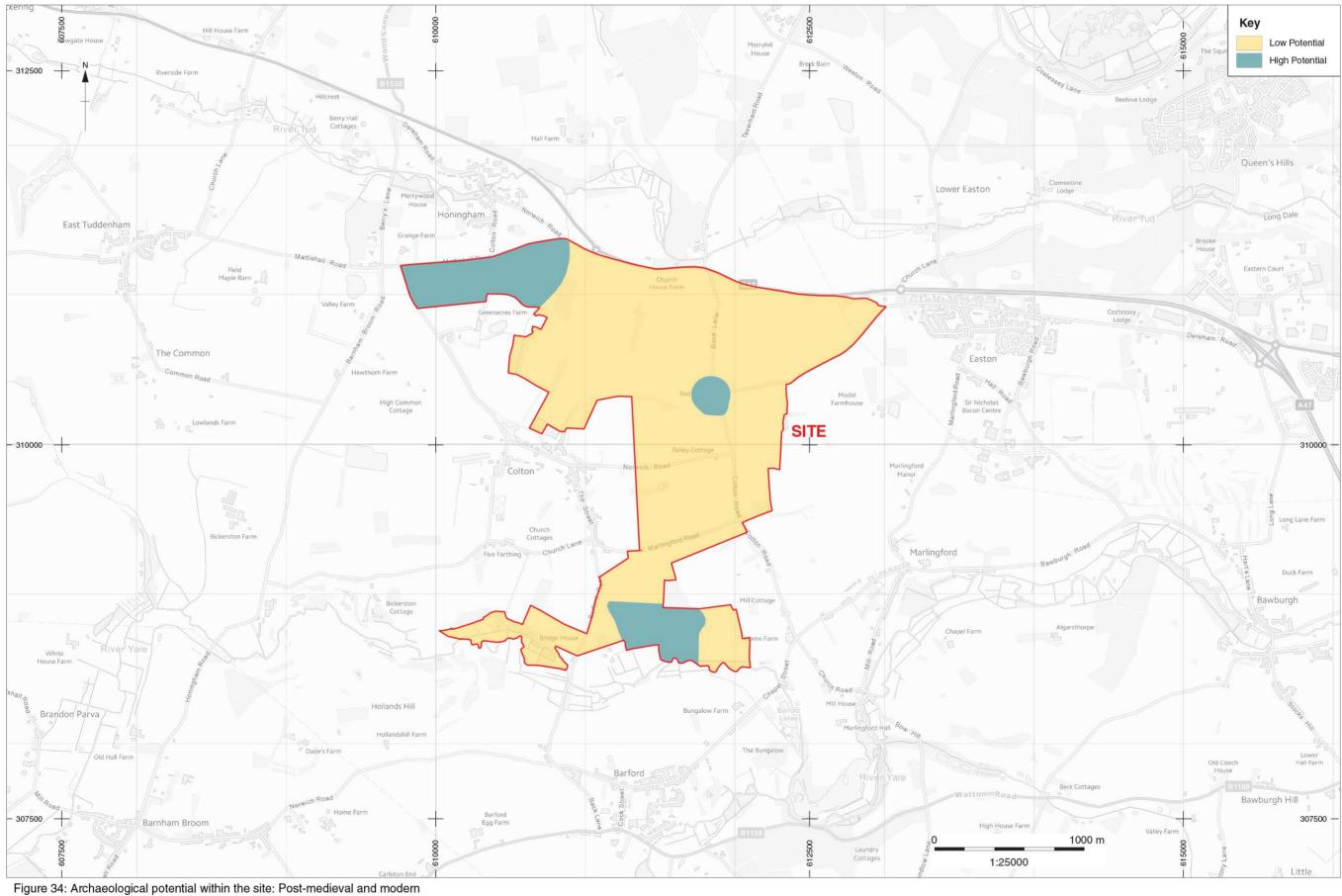






Plate 1: St Peter's Church, Easton (viewed from the south)



Plate 2: View towards the Site from the door of St Peter's Church, Easton, showing the screening woodland (view to the south west)





Plate 3: View of the Site from the woodland south of St Peter's Church, Easton (view to the south west)



Plate 4: Historic hedge on the boundary of Easton and Honingham parishes (viewed from the north west)





Plate 5: Old Hall, Colton



Plate 6: Barn attached to Old Hall, Colton





Plate 7: View of fields to the north west of Greenacres Farm, Honingham, showing woodland screening the farm from the Site



Plate 8: View of the valley to the north east of Greenacres Farm (looking north)





Plate 9: The site of the Bronze Age barrow field north of Grange Lane, Honingham (northing north east)



Plate 10: Site of the evaluation to the north of Grange Lane, Honingham (looking north east)





Plate 11: Sunken lane west of Grange Lane, Honingham



Plate 12: St Andrew's Church, Honingham, with large trees immediately to the west





Plate 13: View from St Andrew's Church towards the Site, showing the A47 (view facing south)



Plate 14: St Mary's Church, Marlingford






Plate 15: View towards the north west from St Mary's churchyard, showing the screening woodland




Plate 16: The Mill at Marlingford





Plate 17: St Botolph's Church, Barford









Head Office/Registered Office/ OA South

Janus House Osney Mead Oxford OX20ES

t:+44(0)1865263800 f:+44(0)1865793496 e:info@oxfordarchaeology.com w:http://oxfordarchaeology.com

OANorth

Mill 3 MoorLane LancasterLA1 1QD

t:+44(0)1524541000 f:+44(0)1524848606 e:oanorth@oxfordarchaeology.com w:http://oxfordarchaeology.com

OAEast

15 Trafalgar Way Bar Hill Cambridgeshire CB238SQ

t:+44(0)1223 850500 e:oaeast@oxfordarchaeology.com w:http://oxfordarchaeology.com



Director: Gill Hey, BA PhD FSA MCIfA Oxford Archaeology Ltd is a Private Limited Company, N⁰: 1618597 and a Registered Charity, N⁰: 285627